

Marin Boat Slips

11093 MARIN STREET

ZONING CODE TEXT AMENDMENT

AND

CONDITIONAL USE AMENDMENT

CITY COMMISSION DECEMBER 8, 2020



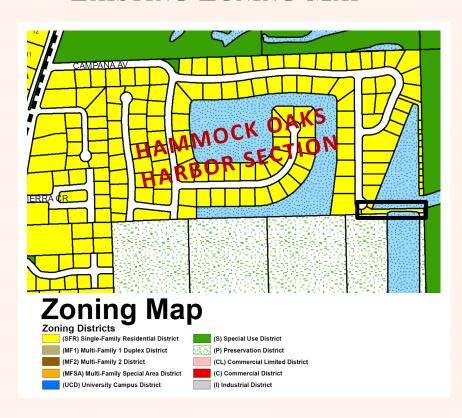


EXISTING LAND USE AND ZONING

CAMPANA AV **Future Land Use Map** Land Use Classifications Residential Multi-Family High Density (150 Feet; 60 Units/Acre) Commercial Low-Rise Intensity (50 Feet; 3.0 F.A.R.) Residential Single-Family Low Density (6 Units/Acre) University Campus Conservation Areas Low Density (6 Units/Acre) Residential Single-Family High Density (9 Units/Acre) Residential Multi-Family Duplex Density (9 Units/Acre) Residential Multi-Family Low Density (50 Feet; 20 Units/Acre) University Campus Multi-Use Area Public Buildings and Grounds Commercial Mid-Rise Intensity (70 Feet; 3.0 F.A.R.) Education Hospital Commercial High-Rise Intensity (150 Feet; 3.0 F.A.R.) Parks and Recreation Community Services Residential Multi-Family Medium Density (70 Feet; 40 Units/Acre) Open Space Industrial

EXISTING FUTURE LAND USE MAP

EXISTING ZONING MAP



REQUESTS:

- 1. Zoning Code Text Amendment
- 2. AMENDMENT TO CONDITIONAL USE

 APPROVAL BY INCREASING THE NUMBER OF

 DOCK SLIPS FROM EIGHT (8) TO NINE (9)

AMENDING APPENDIX A – SITE SPECIFICS

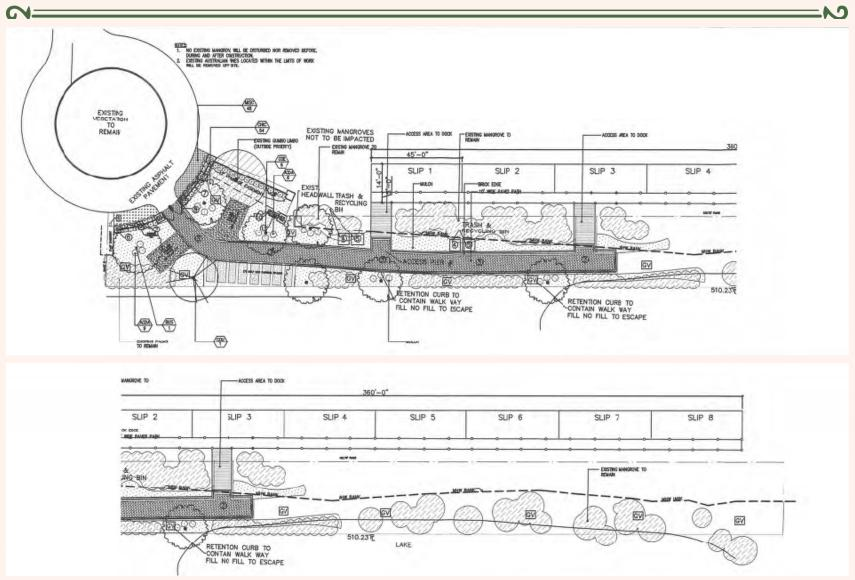
Section A.58 – Hammock Oak Harbor Section 2.

F. The following provisions shall apply exclusively to Hammock Oak Harbor Section 2. Subdivision - A portion of Tract E, Block 4, except as specified in the following provisions, all requirements of this section and all other applicable requirements of the City of Coral Gables Zoning Code and City Code and federal, state, county governments shall apply.

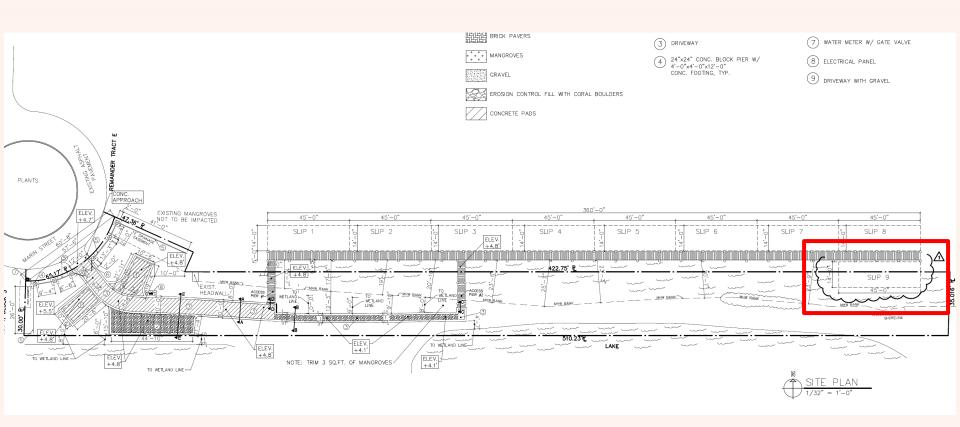
1. Permitted use: Private yacht basin containing **8 9** dock slips pursuant to Section 5-2501.

3. Yacht basin. The number of dock slips shall be **8 9**. The private yacht basin shall satisfy all applicable local, county, state, and federal requirements for the operations permitted pursuant to the approvals granted by the City of Coral Gables. A dock as referenced herein is defined as that portion of a pier where a boat is moored for berthing, embarking or disembarking.

PREVIOUSLY APPROVED SITE PLAN



REVISED SITE PLAN WITH 9TH SLIP



PROPOSED ADDITIONAL 9TH BOAT SLIP


PUBLIC NOTIFICATION



REQUEST: TEXT AMENDMENT

STAFF RECOMMENDATION:

STAFF RECOMMENDS **APPROVAL** OF THE APPLICATION.



Marin Boat Slips

11093 MARIN STREET

ZONING CODE TEXT AMENDMENT

AND

CONDITIONAL USE AMENDMENT

CITY COMMISSION DECEMBER 8, 2020

