

VIA HAND DELIVERY

October 8, 2018

Mr. Ramon Trias
Planning & Zoning Director
City of Coral Gables
427 Biltmore Way, Suite 201
Coral Gables, FL 33134
rtrias@coralgables.com

Re: Application Amendment #1
University of Miami
6500 Red Road (f/k/a United Methodist Church)
Proposed Amendments to:

- Comprehensive Plan Future Land Use Map
- Zoning Code Text
- Zoning Code Map
- Development Agreement

Dear Mr. Trias:

Enclosed please find the University of Miami ("University")'s first amended application (Application Amendment #1) for Comprehensive Plan, Zoning Code, and Development Agreement amendments for the property located at 6500 Red Road (f/k/a United Methodist Church). This amended application is directed to address those helpful comments we received from the Development Review Committee on September 28, 2018 regarding the site-specific zoning on the parcels at issue. Put simply, Application Amendment #1 harmonizes the site-specific zoning requirements to the proposed Zoning Code text amendments.

For your ease of review, we include in this amended application the original application materials together with the proposed revisions addressing the site-specifics. The individual applications are itemized below:

A. Comprehensive Plan Future Land Use Map (Small Scale) amendment from Religious / Institutional classification to University Campus classification. Because the property comprises less than ten (10) acres,

it is eligible for treatment as small scale amendment in accordance with Section 163.3187, Florida Statutes. The proposed amendment is further described in Exhibit A.

- B. Zoning Code text amendments to:
 - Article 4 "Zoning Districts." Section 4-202(G)1 to a. include a description of the new proposed "UCD Frontage F".
 - b. Article 8 – "Definitions" modify the definition of the existing "University Campus District (UCD) Frontage B" and create a new definition for the proposed "University Campus District (UCD) Frontage F".
 - Appendix A "Site Specific Zoning Regulations." c. Minor modifications to Section A-89-Riviera Section Part 14.

The proposed amendments are further described in Exhibit B.

- C. Zoning Map amendment to rezone the property from Special Use District (S) to University Campus District (UCD). The proposed amendment is further described in Exhibit C.
- D. Development Agreement amendment to Exhibit A - Legal Description of Properties within the Main Campus City of Coral Gables, Miami-Dade County, Florida, Areas I and II. proposed amendment is further described in Exhibit D.

We look forward to working with you and your team and, hopefully, to your favorable recommendation to the proposed amendments.



frey S. Bass For the Firm



Exhibit A Comprehensive Plan Future Land Use Map Amendment

The proposed amendment extends the boundary of the University Campus land use classification to the recently purchased property located at 6500 Red Road. The property is adjacent to the University of Miami. The current land use classification of the property is Religious / Institutional.





Existing Land Use Classification: Religious / Institutional



Proposed Land Use Classification: University Campus

Exhibit B Zoning Code Text Amendment

The proposed amendment to the Zoning Code text extends height and setback requirements to the property located at 6500 Red Road. The property was recently purchased by the University of Miami. The property will have heights and setbacks as defined by the new "UCD Frontage F" to reflect the character of development in this area.

Amended Zoning Code Text

Article 4. Section 4-202(G). Performance Standards

- 1. Heights and setbacks of buildings. All new proposed structures and buildings within the UCD District shall comply with the following height and setback requirements. In the event, more restrictive provisions have been approved or a part of the Campus Master Plan, the provisions of the Campus Master Plan shall control.
 - a. UCD Frontage A.
 - i. No structure other than landscape features and a masonry wall with a maximum height of four (4) feet shall be permitted within ten (10) feet from the front property line.
 - ii. A masonry wall with a maximum height of six (6) feet shall be setback at least ten (10) feet from the front property line.
 - iii. Surface parking space shall be setback at least ten (10) feet from the front property line, except that surface parking spaces shall be setback at least seventy-five (75) feet from Mataro Avenue.
 - iv. No building shall be permitted within twenty five (25) feet of the front property line.
 - v. The maximum permitted building height within one hundred (100) feet of the front property line is forty -five (45) feet.
 - vi. The maximum permitted building height between one hundred (100) and nine hundred and forty (940) feet from the front property line shall increase above one hundred (100) feet by one (1) foot in height for every eight (8) feet of additional setback from the front property line.
 - vi. The maximum permitted height shall be one hundred and fifty (150) feet or thirteen (13) stories.
 - viii. For the area UCD Frontage A bounded by Mataro Avenue, Red Road, Corniche Avenue, and San Amaro Drive, maximum building heights shall be two (2) stories.
 - b. UCD Frontage B.
 - i. No structure other than landscape features and a masonry wall with a maximum height of four (4) feet shall be permitted within five (5) feet from the front property line.

- ii. A masonry wall with a maximum height of six (6) feet shall be setback at least five (5) feet from the front property line.
- iii. Surface parking spaces shall be setback at least five (5) feet from the front property line.
- iv. No building shall be permitted within twenty five (25) feet of the front property line.
- v. The maximum permitted building height within one hundred (100) feet of the front property line is sixty-five (65) feet.
- vi. The maximum permitted building height between one hundred (100) and four hundred and forty (440) feet from the front property line shall increase above sixty five (65) feet by one (1) foot in height for every four (4) feet of additional setback from the front property line.
- vii. The maximum permitted height shall be one hundred and fifty (150) feet, or thirteen (13) stories.

c. UCD Frontage C.

- i. A masonry wall with a maximum height of four (4) feet shall be setback at least fifteen (15) feet from the front property line.
- ii. A masonry wall with a maximum height of six (6) feet shall be setback at least twenty-five (25) feet from the front property line.
- iii. Surface parking spaces shall be setback at least twenty-five (25) feet from the front
- iv. No building shall be permitted within fifty (50) feet of the front property line.
- v. The maximum permitted building height within one hundred (100) feet of the front property line is ninety (90) feet.
- vi. The maximum permitted building height between one hundred (100) and one hundred and sixty (160) feet from the front property line shall increase above ninety (90) feet by one (1) foot in height for every one (1) foot of additional setback from the front property line.
- vii. The maximum permitted height shall be one hundred and fifty (150) feet, or thirteen (13) stories.
- viii. A porte-cochere may be extended into a required setback, provided that it does not exceed thirty (30) feet in height and provided that it is set back at least twenty (20) feet from the property line.

d. UCD Frontage D.

- i. No structure other than landscape features and a masonry wall with a maximum height of four (4) feet shall be permitted within five (5) feet from the front property line.
- ii. A masonry wall with a maximum height of six (6) feet shall be setback at least five (5) feet from the front property line.
- iii. Surface parking space shall be setback at least five (5) feet from the front property line.
- iv. No building shall be permitted within twenty (20) feet of the front property line.

- v. The maximum permitted building height within one hundred (100) feet of the front property line shall be ninety (90) feet.
- vi. The maximum permitted building height between one hundred (100) and one hundred and sixty (160) feet from the front property line shall increase above ninety (90) feet by one (1) foot in height for every one (1) foot of additional setback from the front property line.
- vii. The maximum permitted height shall be one hundred and fifty (150) feet, or thirteen (13) stories.
- e. UCD Frontage E.
 - i. Setbacks. None.
 - ii. Height. Three (3) floors or forty-five (45) feet, whichever is less.
- f. UCD Frontage F
 - i. Setbacks. None, except along Red Road where there shall be a 25' setback.
 - ii. Height. Six (6) floors or seventy-two (72) feet, whichever is less.

Article 8 – Definitions

University Campus District (UCD) Frontage E means land within the UCD which has frontage on the following road segments: a) the south side of Levante Avenue <u>from San Amaro Drive to Sagua Avenue</u>; and b) the west side of San Amaro Drive, from Ponce de Leon Boulevard to Levante Avenue.

<u>University Campus District (UCD) Frontage F</u> means land within the UCD which has frontage on the following road segments: a) the north side of Ponce de Leon Boulevard from Red Road to Sagua Avenue, b) the south side of Levante Avenue from Red Road to Sagua Avenue; and c) Red Road from Levante Avenue to Ponce de Leon Boulevard.

Section A-89 - Riviera Section Part 14.

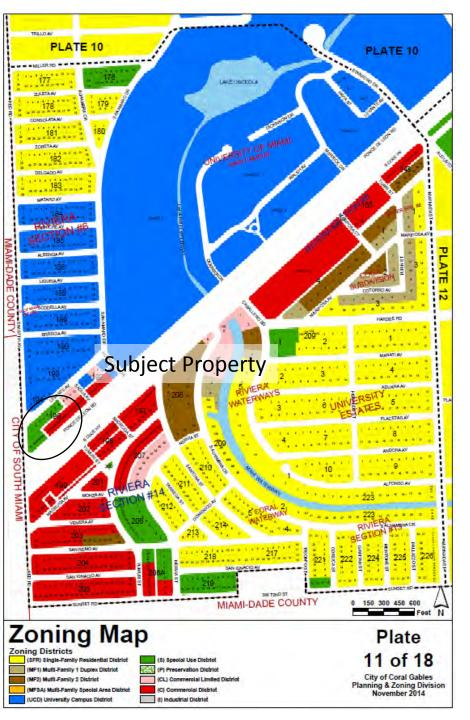
- A. Facing of lots.
 - 1. Lots 15 and 16, Block 203, shall be deemed to face Venera Avenue.
 - 2. Lots 17 and 18, Block 203, shall be deemed to face San Remo Avenue.
- B. Floor area ratio (FAR) provisions for buildings four (4) or more stories in height.
 - 1. See Archived Zoning Code Section 3-6(y).
 - 2. Maximum floor area ratio (FAR) for C District buildings four (4) stories in height located on the following described property shall not exceed 1.5: (2829)
 - a. All lots and tracts in Block 197, 198 and 199.
- C. Height of buildings.

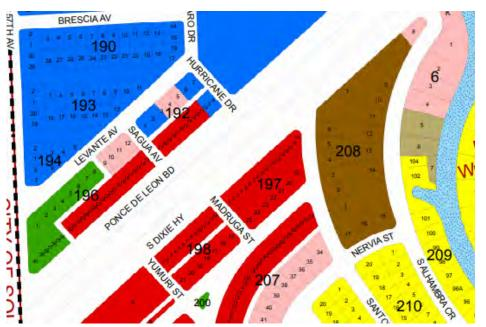
- 1. No buildings or structures shall be constructed or erected on the following described properties to exceed three (3) stories or forty-five (45) feet in height, whichever is less:
 - a. Lots 8 through 21, inclusive, in Block 192.
 - b. Lots 13 through 33 40, inclusive, in Block 196.
 - c. Lots 10 through 29, inclusive, in Block 206.
 - d. All Lots in Blocks 206A and 207. (2771)
- 2. No apartment buildings shall be constructed or erected on the following described properties to exceed four (4) stories or forty-five (45) feet in height, whichever is less:
 - a. All lots and tracts in Blocks 197, 198 and 199.
 - b. All lots in Blocks 201 and 202.
 - c. Lots 3 through 31, inclusive, Block 203.
 - d. Lot 4 through 37, inclusive, Block 204.
 - e. Lots 4 through 37, inclusive, Block 205.
 - f. Lots 4 through 7, inclusive, Lots 9 through 13, inclusive and a portion of Lot 8, Block 208. (2771)
- 3. No commercial buildings shall be constructed or erected on the following described buildings four (4) stories or forty-five (45) feet in height, whichever is less:
 - a. All lots and tracts in Blocks 197, 198, and 199.
 - b. All lots in Blocks 201 and 202.
- c. Lots 3 through 10, inclusive, and Lots 25 through 31, inclusive, Block 203.
 - d. Lots 4 through 37, inclusive, Block 204.
 - e. Lots 4 through 37, inclusive, Block 205.
- 4. No commercial buildings and/or structures shall be erected or altered on the following described properties to exceed six (6) stories or seventy-two (72) feet in height, whichever is less:
 - a. Lots 1, 2, 32, 33 and 34, Block 203.
 - b. Lots 1, 2, 3, 38, 39 and 40, Block 204.
 - c. Lots 1, 2, 3, 38, 39 and 40, Block 205.
- 5. A structural addition, having a tower and cross of approximately sixty-eight (68) feet in height, to the First Methodist Church of South Miami may be constructed on Lots 1 through 5, inclusive, Lots 36 through 40, inclusive, Block 196, according to Plat Book 28, Page 32 of the Public Records of Miami-Dade County, Florida.
- D. Setbacks-Minimum front.
 - 1. In Block 199, according to 2nd Revised Plat thereof, P. B. 28/32, or any replat of all or part of such Block-Fifty-six (56) feet from U.S. Route 1.

- E. Setbacks-Minimum rear.
 - 1. Lots 11 through 16, inclusive, Block 203-Ten (10) feet.
- 2. Lots 17 through 26, inclusive, Block 203-Ten (10) feet.

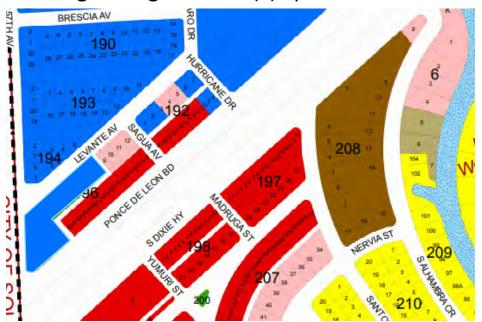
Exhibit C Zoning Map Amendment

The proposed amendment extends the boundary of the University Campus District (UCD) zoning to the recently purchased property located at 6500 Red Road. The property is adjacent to the University of Miami. The current zoning is Special Use District (S). The proposed rezoning will allow academic uses to occur on the property as defined in Section 4-202 of the Zoning Code.





Existing Zoning District: (S) Special Use



Proposed Zoning District: (UCD) University Campus District

Exhibit D Development Agreement Amendment

The proposed amendment amends Exhibit A referred to in the first Recital of Development Agreement between the City of Coral Gables ("City") and the University, approved pursuant to Ordinance No. 2010-31, as amended, to include the property in the boundaries of the Legal Description of the University. The amended legal description follows.





AREA I:

ALL THOSE LOTS, PIECES, PARCELS OR STRIPS OF LAND, SITUATE, LYING AND BEING IN SECTION 30, TOWNSHIP 54 SOUTH, RANGE 41 EAST, CITY OF CORAL GABLES, MIAMI-DADE COUNTY, FLORIDA BEING GENERALLY DESCRIBED AS THE PROPERTIES OWNED IN FEE SIMPLE BY THE UNIVERSITY OF MIAMI, THE SAME BEING MORE PARTICULARLY DESCRIBED AS FOLLOWS, VIZ.:

LOT 1 THROUGH 12, INCLUSIVE, AND LOTS 19 THROUGH 30, INCLUSIVE, IN BLOCK 184 OF "CORAL GABLES RIVIERA SECTION PART 6," ACCORDING TO THE PLAT THEREOF, AS RECORDED IN PLAT BOOK 20 AT PAGE 79 OF THE PUBLIC RECORDS OF DADE COUNTY (NOW MIAMI-DADE COUNTY), FLORIDA.

TOGETHER WITH:

LOTS 1 THROUGH 30, INCLUSIVE, IN BLOCK 185 OF "CORAL GABLES RIVIERA SECTION PART 6," ACCORDING TO THE PLAT THEREOF, AS RECORDED IN PLAT BOOK 20 AT PAGE 79 OF THE PUBLIC RECORDS OF DADE COUNTY (NOW MIAMI-DADE COUNTY), FLORIDA.

TOGETHER WITH:

LOTS 1 THROUGH 6, INCLUSIVE, LOTS 10 THROUGH 12, INCLUSIVE, LOTS 19 THROUGH 21, INCLUSIVE AND LOTS 25 THROUGH 30, INCLUSIVE, IN BLOCK 186 OF "CORAL GABLES RIVIERA SECTION PART 6," ACCORDING TO THE PLAT THEREOF, AS RECORDED IN PLAT BOOK 20 AT PAGE 79 OF THE PUBLIC RECORDS OF DADE COUNTY (NOW MIAMI-DADE COUNTY), FLORIDA.

TOGETHER WITH:

LOTS 1 THROUGH 6, INCLUSIVE, LOTS 25 THROUGH 27, INCLUSIVE, AND LOT 30 IN BLOCK 188 OF "CORAL GABLES RIVIERA SECTION PART 6," ACCORDING TO THE PLAT THEREOF, AS RECORDED IN PLAT BOOK 20 AT PAGE 79 OF THE PUBLIC RECORDS OF DADE COUNTY (NOW MIAMI-DADE COUNTY), FLORIDA.

TOGETHER WITH:

LOT 1, LOTS 4 THROUGH 12, INCLUSIVE, LOT 19, LESS THE SOUTH 70 FEET, LOT 20, LESS THE EAST 20 FEET OF THE SOUTH 70 FEET THEREOF, AND ALL OF LOTS 21 THROUGH 30, INCLUSIVE, IN BLOCK 189 OF "CORAL GABLES RIVIERA SECTION PART 6," ACCORDING TO THE PLAT THEREOF, AS RECORDED IN PLAT BOOK 20 AT PAGE 79 OF THE PUBLIC RECORDS OF DADE COUNTY (NOW MIAMI-DADE COUNTY), FLORIDA.





TOGETHER WITH:

LOTS 1 THROUGH 30, INCLUSIVE, IN BLOCK 190 OF "CORAL GABLES RIVIERA SECTION PART 6," ACCORDING TO THE PLAT THEREOF, AS RECORDED IN PLAT BOOK 20 AT PAGE 79 OF THE PUBLIC RECORDS OF DADE COUNTY (NOW MIAMI-DADE COUNTY), FLORIDA.

TOGETHER WITH:

LOTS 1 THROUGH 20, INCLUSIVE, IN BLOCK 193 OF "CORAL GABLES RIVIERA SECTION PART 6," ACCORDING TO THE PLAT THEREOF, AS RECORDED IN PLAT BOOK 20 AT PAGE 79 OF THE PUBLIC RECORDS OF DADE COUNTY (NOW MIAMI-DADE COUNTY), FLORIDA.

TOGETHER WITH:

LOTS 4 AND 5 IN BLOCK 194 OF "CORAL GABLES RIVIERA SECTION PART 6," ACCORDING TO THE PLAT THEREOF, AS RECORDED IN PLAT BOOK 20 AT PAGE 79 OF THE PUBLIC RECORDS OF DADE COUNTY (NOW MIAMI-DADE COUNTY), FLORIDA.

LESS THEREFROM:

THAT PORTION OF SAID LOT 4 AS CONVEYED TO THE CITY OF CORAL GABLES, A MUNICIPAL CORPORATION OF THE STATE OF FLORIDA, THE SAME AS BEING MORE FULLY DESCRIBED IN THAT CERTAIN SPECIAL WARRANTY DEED RECORDED IN OFFICIAL RECORDS BOOK 16907 AT PAGE 3532 OF THE PUBLIC RECORDS OF DADE COUNTY (NOW MIAMI-DADE COUNTY), FLORIDA. (SAID PORTION OF LOT 4 WAS RE-CONVEYED TO THE UNIVERSITY OF MIAMI BY THAT CERTAIN SPECIAL WARRANTY DEED FROM THE CITY OF CORAL GABLES AS RECORDED IN OFFICIAL RECORDS BOOK 27590 AT PAGE 637 OF THE PUBLIC RECORDS OF MIAMI-DADE COUNTY, FLORIDA.)

TOGETHER WITH:

LOTS 1, 2, 3, 6, 7 AND 8, AND A PORTION OF LOT 4, BLOCK 194, "CORAL GABLES RIVIERA SECTION PART 6," ACCORDING TO THE PLAT THEREOF, AS RECORDED IN PLAT BOOK 20, AT PAGE 79, OF THE PUBLIC RECORDS OF DADE COUNTY, FLORIDA, AND A PORTION OF AVENUE SAGUA, VACATED AND DISCONTINUED PURSUANT TO CORAL GABLES CITY ORDINANCE NO. 842 DATED JULY 27, 1954 AND RECORDED IN OFFICIAL RECORDS BOOK 27887 AT PAGE 4501 OF THE PUBLIC RECORDS OF MIAMIDADE COUNTY, FLORIDA, BEING MORE PARTICULARLY DESCRIBED AS FOLLOWS:

COMMENCE AT THE NORTHWEST CORNER OF THE SOUTHWEST 1/4 OF SECTION 30, TOWNSHIP 54 SOUTH, RANGE 41 EAST, DADE COUNTY, FLORIDA; THENCE SOUTH 00 DEGREES 13 MINUTES 22





SECONDS WEST, ALONG THE WEST LINE OF SAID SECTION 30, FOR 472.32 FEET TO THE INTERSECTION OF THE WESTERLY EXTENSION OF THE NORTH RIGHT-OF-WAY LINE OF SAID AVENUE SAGUA: THENCE NORTH 89 DEGREES 41 MINUTES 10 SECONDS EAST FOR 30.00 FEET TO THE POINT OF BEGINNING OF THE FOLLOWING DESCRIBED PARCEL OF LAND, SAID POINT BEING ON THE EAST RIGHT-OF-WAY LINE OF S.W. 57TH AVENUE (RED ROAD); THENCE CONTINUE NORTH 89 DEGREES 41 MINUTES 10 SECONDS EAST FOR 133.37 FEET; THENCE SOUTH 00 DEGREES 18 MINUTES 50 SECONDS EAST, AT RIGHT ANGLES TO THE LAST DESCRIBED LINE, FOR 13.55 FEET; THENCE NORTH 89 DEGREES 41 MINUTES 10 SECONDS EAST FOR 67.32 FEET; THENCE SOUTH 00 DEGREES 18 MINUTES 14 SECONDS WEST FOR 138.15 FEET TO A POINT, SAID POINT BEING ON THE NORTHERLY RIGHT-OF-WAY OF AVENUE LEVANTE, AS SHOWN ON SAID PLAT OF "CORAL GABLES RIVIERA SECTION PART 6," ACCORDING TO THE PLAT THEREOF, AS RECORDED IN PLAT BOOK 20, AT PAGE 79; THENCE SOUTH 50 DEGREES 19 MINUTES 22 SECONDS WEST, ALONG SAID NORTHERLY RIGHT-OF-WAY LINE OF AVENUE LEVANTE, FOR 163.61 FEET TO A POINT OF CURVE: THENCE SOUTHWESTERLY-WESTERLY, ALONG THE ARC OF A CIRCULAR CURVE TO THE RIGHT, HAVING A RADIUS OF 20.00 FEET AND A CENTRAL ANGLE OF 39 DEGREES 21 MINUTES 48 SECONDS, FOR AN ARC DISTANCE OF 13.74 FEET TO A POINT OF TANGENCY; THENCE SOUTH 89 DEGREES 41 MINUTES 10 SECONDS WEST FOR 42.27 FEET TO A POINT OF CURVE: THENCE WESTERLY-NORTHWESTERLY-NORTHERLY, ALONG THE ARC OF A CIRCULAR CURVE TO THE RIGHT, HAVING A RADIUS OF 20.00 FEET AND A CENTRAL ANGLE OF 90 DEGREES 32 MINUTES 12 SECONDS, FOR AN ARC DISTANCE OF 31.60 FEET TO A POINT OF TANGENCY, SAID POINT BEING ON THE EASTERLY RIGHT-OF-WAY LINE OF S.W. 57TH AVENUE (RED ROAD); THENCE NORTH 00 DEGREES 13 MINUTES 22 SECONDS EAST, ALONG SAID EASTERLY RIGHT-OF-WAY LINE OF S.W. 57TH AVENUE (RED ROAD), FOR 239.82 FEET TO THE POINT OF BEGINNING.

THIS BEING THE SAME PROPERTY RE-CONVEYED TO THE UNIVERSITY OF MIAMI BY THAT CERTAIN SPECIAL WARRANTY DEED FROM THE CITY OF CORAL GABLES AS RECORDED IN OFFICIAL RECORDS BOOK 27590 AT PAGE 637 OF THE PUBLIC RECORDS OF MIAMI-DADE COUNTY, FLORIDA.

TOGETHER WITH:

LOTS 1, 2, THE SOUTHWESTERLY 1/2 OF LOT 3 AND LOTS 6 THROUGH 10, INCLUSIVE, IN BLOCK 192 OF "SECOND REVISED PLAT OF CORAL GABLES RIVIERA SECTION PART 14," ACCORDING TO THE PLAT THEREOF, AS RECORDED IN PLAT BOOK 28 AT PAGE 32 OF THE PUBLIC RECORDS OF DADE COUNTY (NOW MIAMI-DADE COUNTY), FLORIDA.

TOGETHER WITH:

LOTS 1 THROUGH 4, INCLUSIVE, IN BLOCK 1 OF "UNIVERSITY OF MIAMI MAIN CAMPUS FIRST ADDITION," ACCORDING TO THE PLAT THEREOF, AS RECORDED IN PLAT BOOK 87 AT PAGE 10 OF THE PUBLIC RECORDS OF DADE COUNTY (NOW MIAMI-DADE COUNTY), FLORIDA.





TOGETHER WITH:

ALL THOSE STRIPS, LOTS, PIECES OR PARCELS OF LAND, SITUATE, LYING AND BEING IN SECTION 30, TOWNSHIP 54 SOUTH, RANGE 41 EAST, CITY OF CORAL GABLES, MIAMI-DADE COUNTY, FLORIDA BEING RIGHTS OF WAY OR ALLEYS VACATED OR ABANDONED IN FAVOR OF THE UNIVERSITY OF MIAMI, THE SAME BEING MORE PARTICULARLY DESCRIBED AS FOLLOWS, VIZ.:

AVENUE LEPANTO, (NOW KNOWN AS AVENUE APRICALE), AS SHOWN AND DESCRIBED IN THE RECORDED PLAT OF "CORAL GABLES RIVIERA SECTION PART 6," ACCORDING TO THE PLAT THEREOF, AS RECORDED IN PLAT BOOK 20 AT PAGE 79 OF THE PUBLIC RECORDS OF DADE COUNTY (NOW MIAMI-DADE COUNTY), FLORIDA, AS VACATED BY THE CITY OF CORAL GABLES, A MUNICIPAL CORPORATION OF THE STATE OF FLORIDA, PURSUANT TO ORDINANCE NUMBER 1272, DATED MARCH 13, 1962 AND RECORDED IN OFFICIAL RECORDS BOOK 27887 AT PAGE 4505 OF THE PUBLIC RECORDS OF MIAMI-DADE COUNTY, FLORIDA, BUTTED AND BOUNDED AS FOLLOWS:

ON THE NORTH: BY THE SOUTH BOUNDARY OF BLOCK 190 AS SHOWN ON SAID PLAT OF "CORAL GABLES RIVIERA SECTION PART 6," THIS ALSO BEING THE NORTHERLY RIGHT OF WAY LINE OF SAID AVENUE LEPANTO (AVENUE APRICALE).

ON THE EAST: BY THE WESTERLY RIGHT OF WAY LINE OF AVENUE LEVANTE, AS SHOWN ON SAID PLAT OF "CORAL GABLES RIVIERA SECTION PART 6."

ON THE SOUTH: BY THE NORTH BOUNDARY OF BLOCK 193 AS SHOWN ON SAID PLAT OF "CORAL GABLES RIVIERA SECTION PART 6," THIS ALSO BEING THE SOUTH RIGHT OF WAY LINE OF SAID AVENUE LEPANTO (AVENUE APRICALE).

ON THE WEST: BY THE EAST RIGHT OF WAY LINE OF RED ROAD, (S.W. 57TH AVENUE) AS SHOWN ON SAID PLAT OF "CORAL GABLES RIVIERA SECTION PART 6."

TOGETHER WITH:

LOTS 1 THROUGH 8, INCLUSIVE AND LOTS 34 THROUGH 40, INCLUSIVE, AND ALL OF ALLEY NORTHWESTERLY & ADJACENT TO LOTS 34 THROUGH 40, LESS BEGINNING AT THE SOUTHEAST CORNER OF LOT 8 NORTHWESTERLY 10 FEET TO POINT OF BEGINNING, BLOCK 196 OF "SECOND REVISED PLAT OF CORAL GABLES RIVIERA SECTION PART 14," ACCORDING TO THE PLAT THEREOF AS RECORDED IN PLAT BOOK 28, PAGE 32, PUBLIC RECORDS OF MIAMI-DADE COUNTY, FLORIDA.

TOGETHER WITH:

AVENUE SAGUA, AS SHOWN AND DESCRIBED ON THE PLAT OF "CORAL GABLES RIVIERA SECTION PART 6," ACCORDING TO THE PLAT THEREOF, AS RECORDED IN PLAT BOOK 20 AT PAGE 79 OF THE PUBLIC RECORDS OF DADE COUNTY (NOW MIAMI-DADE COUNTY), FLORIDA, THE SAME AS VACATED BY THE CITY OF CORAL GABLES, A MUNICIPAL CORPORATION OF THE STATE OF FLORIDA, PURSUANT TO RESOLUTION NUMBER 842,





DATED JULY 27, 1954 AND RECORDED IN OFFICIAL RECORDS BOOK 27887 AT PAGE 4501 OF THE PUBLIC RECORDS OF MIAMI-DADE COUNTY, FLORIDA, BUTTED AND BOUNDED AS FOLLOWS:

ON THE NORTH: BY THE SOUTH BOUNDARY OF BLOCK 193 AS SHOWN ON SAID PLAT OF "CORAL GABLES RIVIERA SECTION PART 6," THIS ALSO BEING THE NORTHERLY RIGHT OF WAY LINE OF SAID AVENUE SAGUA. ON THE EAST: BY THE WESTERLY RIGHT OF WAY LINE OF AVENUE LEVANTE, AS SHOWN ON SAID PLAT OF "CORAL GABLES RIVIERA SECTION PART 6."

ON THE SOUTH: BY THE NORTH BOUNDARY OF BLOCK 194 AS SHOWN ON SAID PLAT OF "CORAL GABLES RIVIERA SECTION PART 6," THIS ALSO BEING THE SOUTH RIGHT OF WAY LINE OF SAID AVENUE SAGUA.

ON THE WEST: BY THE EAST RIGHT OF WAY LINE OF RED ROAD, (S.W. 57TH AVENUE) AS SHOWN ON SAID PLAT OF "CORAL GABLES RIVIERA SECTION PART 6."

THIS DESCRIPTION INCLUDES THAT PORTION OF AVENUE SAGUA RE-CONVEYED TO THE UNIVERSITY OF MIAMI BY THAT CERTAIN SPECIAL WARRANTY DEED FROM THE CITY OF CORAL GABLES AS RECORDED IN OFFICIAL RECORDS BOOK 27590 AT PAGE 637 OF THE PUBLIC RECORDS OF MIAMI-DADE COUNTY, FLORIDA.

TOGETHER WITH:

THAT PORTION OF AVENUE SCODELLA (AVENUE OVIETO) AS SHOWN AND DESCRIBED IN THE RECORDED PLAT OF "UNIVERSITY OF MIAMI MAIN CAMPUS FIRST ADDITION," ACCORDING TO THE PLAT THEREOF, AS RECORDED IN PLAT BOOK 87 AT PAGE 10, AS VACATED BY THE CITY OF CORAL GABLES, A MUNICIPAL CORPORATION OF THE STATE OF FLORIDA, PURSUANT TO ORDINANCE NUMBER 2794 DATED JULY 26, 1988 AND RECORDED IN OFFICIAL RECORDS BOOK 14887 AT PAGE 207, BOTH OF THE PUBLIC RECORDS OF DADE COUNTY (NOW MIAMI-DADE COUNTY), FLORIDA.

AREA II:

ALL THOSE LOTS, PIECES, PARCELS OR STRIPS OF LAND, SITUATE, LYING AND BEING IN SECTIONS 19 AND 30, TOWNSHIP 54 SOUTH, RANGE 41 EAST, CITY OF CORAL GABLES, MIAMI-DADE COUNTY, FLORIDA BEING GENERALLY DESCRIBED AS THE PROPERTIES OWNED IN FEE SIMPLE BY THE UNIVERSITY OF MIAMI, THE SAME BEING MORE PARTICULARLY DESCRIBED AS FOLLOWS, VIZ.:

LOT 14, 15 AND 16 IN BLOCK 165 OF REVISED PLAT OF "CORAL GABLES RIVIERA SECTION PART 7," ACCORDING TO THE PLAT THEREOF, AS RECORDED IN PLAT BOOK 28 AT PAGE 45 OF THE PUBLIC RECORDS OF DADE COUNTY (NOW MIAMI-DADE COUNTY), FLORIDA.





TOGETHER WITH:

TR. 1 OF "AMENDED PLAT PORTION OF MAIN CAMPUS UNIVERSITY OF MIAMI," ACCORDING TO THE PLAT THEREOF, AS RECORDED IN PLAT BOOK 46 AT PAGE 81 OF THE PUBLIC RECORDS OF DADE COUNTY (NOW MIAMI-DADE COUNTY), FLORIDA. SAID TR. 1 INCLUDES THAT PORTION OF THE UNIVERSITY WATERWAY AS CONVEYED BY QUIT-CLAIM DEED FROM THE CITY OF CORAL GABLES TO THE UNIVERSITY OF MIAMI IN OFFICIAL RECORDS BOOK 27590 AT PAGE 641 OF THE PUBLIC RECORDS OF MIAMI-DADE COUNTY, FLORIDA.

LESS THEREFROM:

THAT PORTION OF SAID TR. 1 AS DEDICATED TO THE CITY OF CORAL GABLES, A MUNICIPAL CORPORATION OF THE STATE OF FLORIDA AS ADDITIONAL RIGHT OF WAY FOR SAN AMARO DRIVE, THE SAME AS MORE FULLY DESCRIBED IN THAT CERTAIN ORDINANCE NUMBER 1206, DATED DECEMBER 13, 1960 AND RECORDED IN OFFICIAL RECORDS BOOK 2464 AT PAGE 556 OF THE PUBLIC RECORDS OF DADE COUNTY (NOW MIAMI-DADE COUNTY), FLORIDA.

TOGETHER WITH:

TR. 2 OF "AMENDED PLAT PORTION OF MAIN CAMPUS UNIVERSITY OF MIAMI," ACCORDING TO THE PLAT THEREOF, AS RECORDED IN PLAT BOOK 46 AT PAGE 81 OF THE PUBLIC RECORDS OF DADE COUNTY (NOW MIAMI-DADE COUNTY), FLORIDA.

LESS THEREFROM:

THAT PORTION OF SAID TR. 2 AS CONVEYED TO THE DR. JOHN D. MACDONALD FOUNDATION, A CORPORATION NOT FOR PROFIT, THE SAME AS MORE FULLY DESCRIBED IN THAT CERTAIN SPECIAL WARRANTY DEED RECORDED IN OFFICIAL RECORDS BOOK 7079 AT PAGE 650 OF THE PUBLIC RECORDS OF DADE COUNTY (NOW MIAMI-DADE COUNTY), FLORIDA.

TOGETHER WITH:

TR. 3 OF "AMENDED PLAT PORTION OF MAIN CAMPUS UNIVERSITY OF MIAMI," ACCORDING TO THE PLAT THEREOF, AS RECORDED IN PLAT BOOK 46 AT PAGE 81 OF THE PUBLIC RECORDS OF DADE COUNTY (NOW MIAMI-DADE COUNTY), FLORIDA.

LESS THEREFROM:

THAT PORTION OF SAID TR. 3 CONVEYED TO THE BOARD OF PUBLIC INSTRUCTION OF DADE COUNTY, FLORIDA (NOW THE MIAMI-DADE COUNTY SCHOOL BOARD) AS MORE FULLY DESCRIBED IN THAT





CERTAIN DEED AS RECORDED IN DEED BOOK 4030 AT PAGE 185 OF THE PUBLIC RECORDS OF DADE COUNTY (NOW MIAMI-DADE COUNTY), FLORIDA.

TOGETHER WITH:

TR. 4 OF "AMENDED PLAT PORTION OF MAIN CAMPUS UNIVERSITY OF MIAMI," ACCORDING TO THE PLAT THEREOF, AS RECORDED IN PLAT BOOK 46 AT PAGE 81 OF THE PUBLIC RECORDS OF DADE COUNTY (NOW MIAMI-DADE COUNTY), FLORIDA.

LESS THEREFROM:

THAT PORTION OF SAID TR. 4 REPLATTED AS TRACT "A" OF "UNIVERSITY OF MIAMI DAUER TRACT," ACCORDING TO THE PLAT THEREOF, AS RECORDED IN PLAT BOOK 161 AT PAGE 60 OF THE PUBLIC RECORDS OF MIAMI-DADE COUNTY, FLORIDA.

TOGETHER WITH:

TR. 5 OF "AMENDED PLAT PORTION OF MAIN CAMPUS UNIVERSITY OF MIAMI," ACCORDING TO THE PLAT THEREOF, AS RECORDED IN PLAT BOOK 46 AT PAGE 81 OF THE PUBLIC RECORDS OF DADE COUNTY (NOW MIAMI-DADE COUNTY), FLORIDA.

TOGETHER WITH:

TR. 6 OF "AMENDED PLAT PORTION OF MAIN CAMPUS UNIVERSITY OF MIAMI," ACCORDING TO THE PLAT THEREOF, AS RECORDED IN PLAT BOOK 46 AT PAGE 81 OF THE PUBLIC RECORDS OF DADE COUNTY (NOW MIAMI-DADE COUNTY), FLORIDA.

LESS THEREFROM:

THAT PORTION OF SAID TR. 6 AS CONVEYED TO THE GREATER MIAMI HILLEL FOUNDATION, INC., PURSUANT TO THAT CERTAIN WARRANTY DEED RECORDED IN DEED BOOK 3803 AT PAGE 455 OF THE PUBLIC RECORDS OF DADE COUNTY (NOW MIAMI-DADE COUNTY), FLORIDA.

AND

THAT PORTION OF SAID TR. 6 AS CONVEYED TO THE TRUSTEES OF THE DIOCESE OF SOUTHEAST FLORIDA, INC., PURSUANT TO THAT CERTAIN WARRANTY DEED RECORDED IN DEED BOOK 3815 AT PAGE 209 OF THE PUBLIC RECORDS OF DADE COUNTY (NOW MIAMI-DADE COUNTY), FLORIDA.





TOGETHER WITH:

TR. 7 OF "AMENDED PLAT PORTION OF MAIN CAMPUS UNIVERSITY OF MIAMI," ACCORDING TO THE PLAT THEREOF, AS RECORDED IN PLAT BOOK 46 AT PAGE 81 OF THE PUBLIC RECORDS OF DADE COUNTY (NOW MIAMI-DADE COUNTY), FLORIDA.

LESS THEREFROM:

THAT PORTION OF SAID TR. 7 AS CONVEYED TO THE FLORIDA BAPTIST CONVENTION, INC. PURSUANT TO THAT CERTAIN WARRANTY DEED RECORDED IN DEED BOOK 3826 AT PAGE 31 OF THE PUBLIC RECORDS OF DADE COUNTY (NOW MIAMI-DADE COUNTY), FLORIDA.

AND

THAT PORTION OF SAID TR. 7 AS CONVEYED TO THE TRUSTEES FOR THE CHRISTIAN SCIENCE ORGANIZATION UNIVERSITY OF MIAMI, INC., PURSUANT TO THAT CERTAIN WARRANTY DEED RECORDED IN OFFICIAL RECORDS BOOK 1609 AT PAGE 72 OF THE PUBLIC RECORDS OF DADE COUNTY (NOW MIAMI-DADE COUNTY), FLORIDA.

AND

THAT PORTION OF SAID TR. 7 AS CONVEYED TO THE BOARD OF TRUSTEES OF THE FLORIDA ANNUAL CONFERENCE OF THE UNITED METHODIST CHURCH, INC., PURSUANT TO THAT CERTAIN WARRANTY DEED RECORDED IN OFFICIAL RECORDS BOOK 8474 AT PAGE 246 OF THE PUBLIC RECORDS OF DADE COUNTY (NOW MIAMI-DADE COUNTY), FLORIDA.

TOGETHER WITH:

TRACT "A" OF "SECOND AMENDED PLAT PORTION OF MAIN CAMPUS UNIVERSITY OF MIAMI," ACCORDING TO THE PLAT THEREOF, AS RECORDED IN PLAT BOOK 77 AT PAGE 66 OF THE PUBLIC RECORDS OF DADE COUNTY (NOW MIAMI-DADE COUNTY), FLORIDA.

TOGETHER WITH:

TRACT "A" OF "UNIVERSITY OF MIAMI DAUER TRACT," ACCORDING TO THE PLAT THEREOF, AS RECORDED IN PLAT BOOK 161 AT PAGE 60 OF THE PUBLIC RECORDS OF MIAMI-DADE COUNTY, FLORIDA.

TOGETHER WITH:

TRACT "B" OF "UNIVERSITY OF MIAMI DAUER TRACT," ACCORDING TO THE PLAT THEREOF, AS RECORDED IN PLAT BOOK 161 AT PAGE 60 OF THE PUBLIC RECORDS OF MIAMI-DADE COUNTY, FLORIDA.





TOGETHER WITH:

ALL THOSE STRIPS, LOTS, PIECES OR PARCELS OF LAND, SITUATE, LYING AND BEING IN SECTIONS 19 AND 30, TOWNSHIP 54 SOUTH, RANGE 41 EAST, CITY OF CORAL GABLES, MIAMI-DADE COUNTY, FLORIDA BEING RIGHTS OF WAY OR ALLEYS VACATED OR ABANDONED IN FAVOR OF THE UNIVERSITY OF MIAMI, THE SAME BEING MORE PARTICULARLY DESCRIBED AS FOLLOWS, VIZ.:

A PORTION OF GEO. E. MERRICK STREET, AS SHOWN AND DESCRIBED IN THOSE CERTAIN PLATS ENTITLED "REVISED PLAT OF CORAL GABLES RIVIERA SECTION PART 7," ACCORDING TO THE PLAT THEREOF, AS RECORDED IN PLAT BOOK 28 AT PAGE 45 AND "AMENDED PLAT PORTION OF MAIN CAMPUS UNIVERSITY OF MIAMI," ACCORDING TO THE PLAT THEREOF, AS RECORDED IN PLAT BOOK 46 AT PAGE 81, BOTH OF THE PUBLIC RECORDS OF DADE COUNTY (NOW MIAMI-DADE COUNTY), FLORIDA, AS VACATED BY THE CITY OF CORAL GABLES, A MUNICIPAL CORPORATION OF THE STATE OF FLORIDA, PURSUANT TO ORDINANCE NUMBER 976, DATED JUNE 26, 1956 AND RECORDED IN OFFICIAL RECORDS BOOK 27887 AT PAGE 4503 OF THE PUBLIC RECORDS OF MIAMI-DADE COUNTY, FLORIDA, BUTTED AND BOUNDED AS FOLLOWS:

ON THE NORTHEAST: BY THE SOUTHWESTERLY RIGHT OF WAY LINE OF MILLER DRIVE, NOW KNOWN AS HENRY KING STANFORD DRIVE, AS SHOWN ON SAID PLAT OF "AMENDED PLAT PORTION OF MAIN CAMPUS UNIVERSITY OF MIAMI."

ON THE SOUTHEAST: BY THE NORTHWESTERLY BOUNDARY OF BLOCK 165 OF SAID PLAT OF "REVISED PLAT OF CORAL GABLES RIVIERA SECTION PART 7," THIS ALSO BEING THE SOUTHEASTERLY RIGHT OF WAY LINE OF SAID GEO. E. MERRICK STREET.

ON THE SOUTHWEST: BY THE NORTHEASTERLY RIGHT OF WAY LINE OF PAVIA STREET, AS SHOWN ON SAID PLAT OF "REVISED PLAT OF CORAL GABLES RIVIERA SECTION PART 7."

ON THE NORTHWEST: BY A SOUTHEASTERLY BOUNDARY OF TR. 1 OF SAID PLAT OF "AMENDED PLAT PORTION OF MAIN CAMPUS UNIVERSITY OF MIAMI," THIS ALSO BEING THE NORTHWESTERLY RIGHT OF WAY LINE OF SAID GEO. E. MERRICK STREET.

TOGETHER WITH:

THAT PORTION OF UNIVERSITY DRIVE AS VACATED BY THE CITY OF CORAL GABLES, A MUNICIPAL CORPORATION OF THE STATE OF FLORIDA, PURSUANT TO ORDINANCE NUMBER 2244 DATED MAY 12, 1977 AND RECORDED IN OFFICIAL RECORDS BOOK 27887 AT PAGE 4509 OF THE PUBLIC RECORDS OF MIAMI-DADE COUNTY, FLORIDA, THE SAME LYING SOUTHWESTERLY OF THE NORTHWESTERLY PROLONGATION OF THE SOUTHWESTERLY RIGHT OF WAY LINE OF AVENUE PISANO, AS SHOWN AND DESCRIBED IN THE RECORDED PLAT OF "AMENDED PLAT PORTION OF MAIN CAMPUS UNIVERSITY OF MIAMI," ACCORDING TO THE PLAT THEREOF, AS RECORDED IN PLAT BOOK 46 AT PAGE 81, LESS THAT PORTION OF SAID UNIVERSITY DRIVE AS REPLATTED BY "SECOND AMENDED PLAT PORTION OF MAIN CAMPUS UNIVERSITY OF MIAMI," ACCORDING TO THE PLAT THEREOF, AS RECORDED IN PLAT BOOK 77 AT PAGE 66, BOTH OF THE PUBLIC RECORDS OF DADE COUNTY (NOW MIAMI-DADE COUNTY), FLORIDA.





TOGETHER WITH:

TRACT "C" OF "SECOND AMENDED PLAT PORTION OF MAIN CAMPUS UNIVERSITY OF MIAMI," ACCORDING TO THE PLAT THEREOF, AS RECORDED IN PLAT BOOK 77 AT PAGE 66, OF THE PUBLIC RECORDS OF DADE COUNTY (NOW MIAMI-DADE COUNTY), FLORIDA, AS VACATED BY THE CITY OF CORAL GABLES, A MUNICIPAL CORPORATION OF THE STATE OF FLORIDA, PURSUANT TO ORDINANCE NUMBER 2244 DATED MAY 12, 1977 AND RECORDED IN OFFICIAL RECORDS BOOK 27887 AT PAGE 4509 OF THE PUBLIC RECORDS OF MIAMI-DADE COUNTY, FLORIDA.

TOGETHER WITH:

THAT PORTION OF THEO. DICKINSON DRIVE AS SHOWN AND DESCRIBED IN THE RECORDED PLAT OF "AMENDED PLAT PORTION OF MAIN CAMPUS UNIVERSITY OF MIAMI," ACCORDING TO THE PLAT THEREOF, AS RECORDED IN PLAT BOOK 46 AT PAGE 81, AS VACATED BY THE CITY OF CORAL GABLES, A MUNICIPAL CORPORATION OF THE STATE OF FLORIDA, PURSUANT TO ORDINANCE NUMBER 2682 DATED FEBRUARY 24, 1987 AND RECORDED IN OFFICIAL RECORDS BOOK 13227 AT PAGE 1306, BOTH OF THE PUBLIC RECORDS OF DADE COUNTY (NOW MIAMI-DADE COUNTY), FLORIDA.

TOGETHER WITH:

THAT PORTION OF MILLER DRIVE, AS SHOWN AND DESCRIBED IN THE RECORDED PLAT OF "SECOND AMENDED PLAT PORTION OF MAIN CAMPUS UNIVERSITY OF MIAMI," ACCORDING TO THE PLAT THEREOF, AS RECORDED IN PLAT BOOK 77 AT PAGE 66 OF THE PUBLIC RECORDS OF DADE COUNTY (NOW MIAMI-DADE COUNTY), FLORIDA, AS VACATED BY THE CITY OF CORAL GABLES, A MUNICIPAL CORPORATION OF THE STATE OF FLORIDA, PURSUANT TO ORDINANCE NUMBER 3392 DATED JULY 13, 1999 AND RECORDED APRIL 15, 2003 UNDER MIAMI-DADE COUNTY CLERK'S FILE NUMBER 2003R247184 IN OFFICIAL RECORDS BOOK 21174 AT PAGE 5014 OF THE PUBLIC RECORDS OF MIAMI-DADE COUNTY, FLORIDA.

TOGETHER WITH:

TRACT "B" OF "SECOND AMENDED PLAT PORTION OF MAIN CAMPUS UNIVERSITY OF MIAMI," ACCORDING TO THE PLAT THEREOF, AS RECORDED IN PLAT BOOK 77 AT PAGE 66, OF THE PUBLIC RECORDS OF DADE COUNTY (NOW MIAMI-DADE COUNTY), FLORIDA, AS VACATED BY THE CITY OF CORAL GABLES, A MUNICIPAL CORPORATION OF THE STATE OF FLORIDA, PURSUANT TO ORDINANCE NUMBER 3392 DATED JULY 13, 1999 AND RECORDED APRIL 15, 2003 UNDER MIAMI-DADE COUNTY CLERK'S FILE NUMBER 2003R247184 IN OFFICIAL RECORDS BOOK 21174 AT PAGE 5014 OF THE PUBLIC RECORDS OF MIAMI-DADE COUNTY, FLORIDA.





TOGETHER WITH:

"THEO. DICKINSON DRIVE"

A STRIP OF LAND SITUATE, LYING AND BEING IN SECTION 30, TOWNSHIP 54 SOUTH, RANGE 41 EAST, CITY OF CORAL GABLES, MIAMI-DADE COUNTY, FLORIDA, IDENTIFIED AS "THEO. DICKINSON DRIVE", THE SAME AS MORE FULLY DESCRIBED ON THE RECORDED PLAT OF "AMENDED PLAT PORTION OF MAIN CAMPUS UNIVERSITY OF MIAMI," ACCORDING TO THE PLAT THEREOF, AS RECORDED IN PLAT BOOK 46 AT PAGE 81 OF THE PUBLIC RECORDS OF DADE COUNTY (NOW MIAMI-DADE COUNTY), FLORIDA, BEING BUTTED AND BOUNDED AS FOLLOWS, VIZ.:

ON THE SOUTH: BY THE NORTHERLY RIGHT OF WAY LINE OF "PONCE DE LEON BLVD". (UNIVERSITY CONCOURSE) AS SHOWN ON SAID PLAT.

ON THE WEST: BY THE WESTERLY RIGHT OF WAY LINE OF SAID "THEO. DICKINSON DRIVE" AS SHOWN ON SAID PLAT.

ON THE NORTH: BY THE WESTERLY RIGHT OF WAY LINE OF "GEO. E. MERRICK ST." AS SHOWN ON SAID PLAT.

ON THE EAST: BY THE EASTERLY RIGHT OF WAY LINE OF SAID "THEO. DICKINSON DRIVE" AS SHOWN ON SAID PLAT.

THIS BEING THE SAME STRIP OF LAND VACATED BY CORAL GABLES CITY ORDINANCE NUMBER 2011-03 ADOPTED BY THE CITY COMMISSION OF THE CITY OF CORAL GABLES ON JANUARY 25, 2011 AND RECORDED IN OFFICIAL RECORDS BOOK 27724 AT PAGE 2651 OF THE PUBLIC RECORDS OF MIAMIDADE COUNTY, FLORIDA.

NOTE: THIS DESCRIPTION INCLUDES THAT PORTION OF SAID "THEO. DICKINSON DRIVE" AS VACATED BY THE CITY OF CORAL GABLES PURSUANT TO CITY ORDINANCE NUMBER 2682, ADOPTED FEBRUARY 24, 1987 AND RECORDED MARCH 30, 1987 IN OFFICIAL RECORDS BOOK 13227 AT PAGE 1306 OF THE PUBLIC RECORDS OF DADE COUNTY (NOW MIAMI-DADE COUNTY), FLORIDA. THIS VACATED PORTION OF THE RIGHT OF WAY WAS INCLUDED IN THE FOREGOING LEGAL DESCRIPTION DUE TO THE POSITIONAL UNCERTAINTY OF THE LEGAL DESCRIPTION FOR SAME SET FORTH IN SAID CITY ORDINANCE.

"WM. E. WALSH AVE."

A STRIP OF LAND SITUATE, LYING AND BEING IN SECTION 30, TOWNSHIP 54 SOUTH, RANGE 41 EAST, CITY OF CORAL GABLES, MIAMI-DADE COUNTY, FLORIDA, IDENTIFIED AS "WM. E. WALSH AVE.", THE SAME AS MORE FULLY DESCRIBED ON THE RECORDED PLAT OF "AMENDED PLAT PORTION OF MAIN CAMPUS UNIVERSITY OF MIAMI," ACCORDING TO THE PLAT THEREOF, AS RECORDED IN PLAT BOOK 46 AT PAGE 81 OF THE PUBLIC RECORDS OF DADE COUNTY (NOW MIAMI-DADE COUNTY), FLORIDA, AND THE RECORDED PLAT OF "UNIVERSITY OF MIAMI DAUER TRACT," ACCORDING TO THE PLAT THEREOF,





AS RECORDED IN PLAT BOOK 161 AT PAGE 60 OF THE PUBLIC RECORDS OF MIAMI-DADE COUNTY, FLORIDA BEING BUTTED AND BOUNDED AS FOLLOWS, VIZ.:

ON THE WEST: BY THE WESTERLY RIGHT OF WAY LINE OF "THEO. DICKINSON DRIVE" AS SHOWN ON SAID PLATS OF "AMENDED PLAT PORTION OF MAIN CAMPUS UNIVERSITY OF MIAMI" AND "UNIVERSITY OF MIAMI DAUER TRACT."

ON THE NORTH: BY THE NORTHERLY RIGHT OF WAY LINE OF SAID "WM. E. WALSH AVE." AS SHOWN ON SAID PLAT OF "AMENDED PLAT PORTION OF MAIN CAMPUS UNIVERSITY OF MIAMI."

ON THE EAST: BY THE WESTERLY RIGHT OF WAY LINE OF "GEO. E. MERRICK ST." AS SHOWN ON SAID PLATS OF "AMENDED PLAT PORTION OF MAIN CAMPUS UNIVERSITY OF MIAMI AND UNIVERSITY OF MIAMI DAUER TRACT."

ON THE SOUTH: BY THE SOUTHERLY RIGHT OF WAY LINE OF SAID "WM. E. WALSH AVE." AS SHOWN ON SAID PLAT OF "AMENDED PLAT PORTION OF MAIN CAMPUS UNIVERSITY OF MIAMI."

THIS BEING THE SAME STRIP OF LAND VACATED BY CORAL GABLES CITY ORDINANCE NUMBER 2011-03 ADOPTED BY THE CITY COMMISSION OF THE CITY OF CORAL GABLES ON JANUARY 25, 2011 AND RECORDED IN OFFICIAL RECORDS BOOK 27724 AT PAGE 2651 OF THE PUBLIC RECORDS OF MIAMIDADE COUNTY, FLORIDA.

"GEO. E. MERRICK ST."

A STRIP OF LAND SITUATE, LYING AND BEING IN SECTION 30, TOWNSHIP 54 SOUTH, RANGE 41 EAST, CITY OF CORAL GABLES, MIAMI-DADE COUNTY, FLORIDA, IDENTIFIED AS "GEO. E. MERRICK ST.", THE SAME AS MORE FULLY DESCRIBED ON THE RECORDED PLAT OF "AMENDED PLAT PORTION OF MAIN CAMPUS UNIVERSITY OF MIAMI," ACCORDING TO THE PLAT THEREOF, AS RECORDED IN PLAT BOOK 46 AT PAGE 81 OF THE PUBLIC RECORDS OF DADE COUNTY (NOW MIAMI-DADE COUNTY), FLORIDA, BEING BUTTED AND BOUNDED AS FOLLOWS, VIZ.:

ON THE SOUTH: BY THE NORTHERLY RIGHT OF WAY LINE OF "PONCE DE LEON BLVD." (UNIVERSITY CONCOURSE) AS SHOWN ON SAID PLAT.

ON THE WEST: BY THE WESTERLY RIGHT OF WAY LINE OF SAID "GEO. E. MERRICK ST." AS SHOWN ON SAID PLAT.

ON THE NORTH: BY THE NORTHERLY RIGHT OF WAY LINE OF "GEO. E. MERRICK ST." AS SHOWN ON SAID PLAT.

ON THE EAST: BY THE EASTERLY RIGHT OF WAY LINE OF SAID "GEO. E. MERRICK ST.", EXTENDING NORTHERLY AND EASTERLY FROM ITS POINT OF INTERSECTION WITH THE AFOREMENTIONED NORTHERLY RIGHT OF WAY LINE OF "PONCE DE LEON BLVD." (UNIVERSITY CONCOURSE) TO A POINT OF INTERSECTION WITH THE NORTHERLY PROLONGATION OF THE WESTERLY RIGHT OF WAY LINE OF "PAVIA ST." AS SHOWN ON SAID PLAT AND NORTHERLY ALONG SAID NORTHERLY PROLONGATION OF THE WESTERLY RIGHT OF WAY LINE OF "PAVIA ST." TO ITS POINT OF INTERSECTION WITH SAID NORTHERLY RIGHT OF WAY LINE OF "GEO. E. MERRICK ST." AS SHOWN ON SAID PLAT. SAID





NORTHERLY PROLONGATION OF THE WESTERLY RIGHT OF WAY LINE OF "PAVIA ST." IS THE SAME AS THE WESTERLY LINE OF A PORTION OF SAID "GEO. E. MERRICK ST." AS PREVIOUSLY VACATED BY THE CITY COMMISSION OF THE CITY OF CORAL GABLES, FLORIDA, PURSUANT TO ORDINANCE NUMBER 976, AS PASSED AND ADOPTED ON JUNE 26, 1956 AND RECORDED IN OFFICIAL RECORDS BOOK 27887 AT PAGE 4503 OF THE PUBLIC RECORDS OF MIAMI-DADE COUNTY, FLORIDA.

THIS BEING THE SAME STRIP OF LAND VACATED BY CORAL GABLES CITY ORDINANCE NUMBER 2011-03 ADOPTED BY THE CITY COMMISSION OF THE CITY OF CORAL GABLES ON JANUARY 25, 2011 AND RECORDED IN OFFICIAL RECORDS BOOK 27724 AT PAGE 2651 OF THE PUBLIC RECORDS OF MIAMIDADE COUNTY, FLORIDA.

TOGETHER WITH:

"HENRY KING STANFORD DRIVE/PAVIA ST./AVE. LEVANTE"
PARCELS ABUTTING PROPERTIES OWNED BY RELIGIOUS ENTITIES

THOSE CERTAIN PARCELS OF LAND ABUTTING THE PROPERTIES OF SEVERAL RELIGIOUS ENTITIES, SITUATE, LYING AND BEING IN SECTION 30, TOWNSHIP 54 SOUTH, RANGE 41 EAST, CITY OF CORAL GABLES, MIAMI-DADE COUNTY, FLORIDA, IDENTIFIED AS PORTIONS OF "AVE. LEVANTE", "PAVIA ST." AND "HENRY KING STANFORD DRIVE" (AS CHANGED PER CITY OF CORAL GABLES RESOLUTION NUMBER 22882 AND REFERRED TO AS SUCH FOR THE BALANCE OF THESE LEGAL DESCRIPTIONS), FORMERLY KNOWN AS "MILLER DRIVE," THE SAME AS MORE FULLY DESCRIBED ON THE RECORDED PLAT OF "AMENDED PLAT PORTION OF MAIN CAMPUS UNIVERSITY OF MIAMI," ACCORDING TO THE PLAT THEREOF, AS RECORDED IN PLAT BOOK 46 AT PAGE 81 OF THE PUBLIC RECORDS OF DADE COUNTY (NOW MIAMI-DADE COUNTY), FLORIDA AND BEING MORE PARTICULARLY DESCRIBED BY METES AND BOUNDS AS FOLLOWS, VIZ.:

PARCEL I:

A PORTION OF "HENRY KING STANFORD DRIVE" ABUTTING PROPERTY OWNED BY THE BOARD OF TRUSTEES OF THE FLORIDA ANNUAL CONFERENCE OF THE UNITED METHODIST CHURCH, INC. AS RECORDED IN OFFICIAL RECORDS BOOK 8474 AT PAGE 335 OF THE PUBLIC RECORDS OF DADE COUNTY (NOW MIAMI-DADE COUNTY), FLORIDA. (HEREINAFTER, "THE METHODIST PROPERTY.")

COMMENCE AT THE POINT OF INTERSECTION OF THE CENTERLINE OF "HENRY KING STANFORD DRIVE" AND THE NORTHWESTERLY RIGHT OF WAY LINE OF "PONCE DE LEON BLVD." (UNIVERSITY CONCOURSE), THE LOCATION OF WHICH IS MORE FULLY DESCRIBED ON SAID RECORDED PLAT OF "AMENDED PLAT PORTION OF MAIN CAMPUS UNIVERSITY OF MIAMI;" THENCE N39°40'30"E ALONG SAID CENTERLINE OF "HENRY KING STANFORD DRIVE" FOR 250.00 FEET TO A POINT OF CURVATURE OF A CIRCULAR CURVE CONCAVE TO THE SOUTHWEST, THE SAME POINT OF CURVATURE ALSO BEING A POINT OF INTERSECTION WITH THE CENTERLINE OF "AVE. LEVANTE" AS SHOWN ON SAID PLAT OF





"AMENDED PLAT PORTION OF MAIN CAMPUS UNIVERSITY OF MIAMI;" THENCE NORTHWESTERLY ALONG SAID CENTERLINE OF "HENRY KING STANFORD DRIVE" AND THE ARC OF SAID CURVE, HAVING A RADIUS OF 979.52 FEET AND A CENTRAL ANGLE OF 11°26'55" FOR 195.72 FEET TO THE POINT OF BEGINNING OF THE HEREINAFTER DESCRIBED PARCEL OF LAND; THENCE DEPARTING SAID CENTERLINE OF "HENRY KING STANFORD DRIVE", S38°52'35"W ALONG A LINE RADIAL TO THE LAST DESCRIBED CURVE FOR 50.00 FEET TO A POINT OF INTERSECTION WITH THE SOUTHWESTERLY RIGHT OF WAY LINE OF SAID "HENRY KING STANFORD DRIVE" AND THE MOST EASTERLY CORNER OF THE METHODIST PROPERTY; THENCE NORTHWESTERLY ALONG THE ARC OF A CIRCULAR CURVE, THE SAME BEING THE SOUTHWESTERLY RIGHT OF WAY LINE OF "HENRY KING STANFORD DRIVE" AND THE NORTHEASTERLY LINE OF THE METHODIST PROPERTY. HAVING A RADIUS OF 929.52 FEET AND A CENTRAL ANGLE OF 07°52'21" FOR 127.72 FEET TO THE POINT OF TANGENCY; THENCE N58°59'45"W ALONG SAID SOUTHWESTERLY RIGHT OF WAY LINE OF "HENRY KING STANFORD DRIVE" AND THE NORTHEASTERLY LINE OF THE METHODIST PROPERTY FOR 23.86 FEET TO THE MOST NORTHERLY CORNER OF SAID METHODIST PROPERTY; THENCE DEPARTING SAID SOUTHWESTERLY RIGHT OF WAY LINE OF "HENRY KING STANFORD DRIVE" AND THE NORTHEASTERLY LINE OF THE METHODIST PROPERTY, N31°00'15"E FOR 50.00 FEET TO A POINT OF INTERSECTION WITH SAID CENTERLINE OF "HENRY KING STANFORD DRIVE"; THENCE S58°59'45"E ALONG SAID CENTERLINE OF "HENRY KING STANFORD DRIVE" FOR 23.86 FEET TO A POINT OF CURVATURE OF A CIRCULAR CURVE CONCAVE TO THE SOUTHWEST; THENCE SOUTHEASTERLY ALONG SAID CENTERLINE OF "HENRY KING STANFORD DRIVE" AND THE ARC OF SAID CURVE, HAVING A RADIUS OF 979.52 FEET AND A CENTRAL ANGLE OF 07°52'21" FOR 134.58 FEET TO THE POINT OF BEGINNING.

THIS BEING THE SAME STRIP OF LAND VACATED BY CORAL GABLES CITY ORDINANCE NUMBER 2011-03 ADOPTED BY THE CITY COMMISSION OF THE CITY OF CORAL GABLES ON JANUARY 25, 2011 AND RECORDED IN OFFICIAL RECORDS BOOK 27724 AT PAGE 2651 OF THE PUBLIC RECORDS OF MIAMIDADE COUNTY, FLORIDA.

SAID STRIP OF LAND WAS FURTHER CONVEYED TO THE UNIVERSITY OF MIAMI BY THE BOARD OF TRUSTEES OF THE FLORIDA ANNUAL CONFERENCE OF THE UNITED METHODIST CHURCH, INC., PURSUANT TO THAT CERTAIN CORRECTIVE QUIT-CLAIM DEED RECORDED IN OFFICIAL RECORDS BOOK 27823 AT PAGE 4088 OF THE PUBLIC RECORDS OF MIAMI-DADE COUNTY, FLORIDA.

PARCEL II

A PORTION OF "PAVIA ST." ABUTTING PROPERTY OWNED BY THE BOARD OF TRUSTEES OF THE FLORIDA ANNUAL CONFERENCE OF THE UNITED METHODIST CHURCH, INC. AS RECORDED IN OFFICIAL RECORDS BOOK 8474 AT PAGE 335 OF THE PUBLIC RECORDS OF DADE COUNTY (NOW MIAMI-DADE COUNTY), FLORIDA. (HEREINAFTER, "THE METHODIST PROPERTY.")

COMMENCE AT THE POINT OF INTERSECTION OF THE CENTERLINE OF "HENRY KING STANFORD DRIVE" AND THE NORTHWESTERLY RIGHT OF WAY LINE OF "PONCE DE LEON BLVD." (UNIVERSITY CONCOURSE), THE LOCATION OF WHICH IS MORE FULLY DESCRIBED ON SAID RECORDED PLAT OF





"AMENDED PLAT PORTION OF MAIN CAMPUS UNIVERSITY OF MIAMI;" THENCE N39°40'30"E ALONG SAID CENTERLINE OF "HENRY KING STANFORD DRIVE" FOR 250.00 FEET TO A POINT OF INTERSECTION WITH THE CENTERLINE OF "AVE. LEVANTE" AS SHOWN ON SAID PLAT OF "AMENDED PLAT PORTION OF MAIN CAMPUS UNIVERSITY OF MIAMI;" THENCE S50°19'30"W ALONG SAID CENTERLINE OF "AVE. LEVANTE" AS SHOWN ON SAID PLAT OF "AMENDED PLAT PORTION OF MAIN CAMPUS UNIVERSITY OF MIAMI" FOR 265.35 FEET TO A POINT OF CURVATURE OF THE ARC OF A CIRCULAR CURVE CONCAVE TO THE NORTH; THENCE SOUTHWESTERLY, WESTERLY AND NORTHWESTERLY ALONG SAID CENTERLINE OF "AVE. LEVANTE" AND ALONG THE ARC OF SAID CURVE, HAVING A RADIUS OF 55.00 FEET AND A CENTRAL ANGLE OF 90°00'00" FOR 86.39 FEET TO A POINT OF INTERSECTION WITH THE CENTERLINE OF "PAVIA ST." AS SHOWN SAID PLAT OF "AMENDED PLAT PORTION OF MAIN CAMPUS UNIVERSITY OF MIAMI" AND THE POINT OF TANGENCY; THENCE N39°40'30"W ALONG SAID CENTERLINE OF "AVE. LEVANTE" FOR 129.50 FEET TO THE POINT OF BEGINNING OF THE HEREINAFTER DESCRIBED PARCEL OF LAND; THENCE CONTINUE N39°40'30"W ALONG SAID CENTERLINE OF "AVE. LEVANTE" FOR 95.55 FEET; THENCE DEPARTING SAID CENTERLINE OF "AVE. LEVANTE", N50°19'30"E FOR 30.00 FEET TO A POINT OF INTERSECTION WITH THE NORTHEASTERLY RIGHT OF WAY LINE OF SAID "AVE. LEVANTE" AND THE MOST WESTERLY CORNER OF THE METHODIST PROPERTY: THENCE S39°40'30"E ALONG SAID NORTHEASTERLY RIGHT OF WAY LINE OF "AVE. LEVANTE" AND THE SOUTHWESTERLY LINE OF THE METHODIST PROPERTY FOR 95.55 FEET TO THE MOST SOUTHERLY CORNER OF THE METHODIST PROPERTY; THENCE DEPARTING SAID NORTHEASTERLY RIGHT OF WAY LINE OF "AVE. LEVANTE" AND THE SOUTHWESTERLY LINE OF THE METHODIST PROPERTY, \$50°19'30"W FOR 30.00 FEET TO THE POINT OF BEGINNING.

THIS BEING THE SAME STRIP OF LAND VACATED BY CORAL GABLES CITY ORDINANCE NUMBER 2011-03 ADOPTED BY THE CITY COMMISSION OF THE CITY OF CORAL GABLES ON JANUARY 25, 2011 AND RECORDED IN OFFICIAL RECORDS BOOK 27724 AT PAGE 2651 OF THE PUBLIC RECORDS OF MIAMIDADE COUNTY, FLORIDA. SAID STRIP OF LAND WAS FURTHER CONVEYED TO THE UNIVERSITY OF MIAMI BY THE BOARD OF TRUSTEES OF THE FLORIDA ANNUAL CONFERENCE OF THE UNITED METHODIST CHURCH, INC., PURSUANT TO THAT CERTAIN CORRECTIVE QUIT-CLAIM DEED RECORDED IN OFFICIAL RECORDS BOOK 27823 AT PAGE 4088 OF THE PUBLIC RECORDS OF MIAMI-DADE COUNTY, FLORIDA.

PARCEL III

THOSE PORTIONS OF "AVE. LEVANTE" AND "PAVIA ST." ABUTTING PROPERTY OWNED BY THE TRUSTEES FOR THE CHRISTIAN SCIENCE ORGANIZATION, UNIVERSITY OF MIAMI, INC. AS RECORDED IN OFFICIAL RECORDS BOOK 1609 AT PAGE 72 OF THE PUBLIC RECORDS OF DADE COUNTY (NOW MIAMIDADE COUNTY), FLORIDA. (HEREINAFTER, "THE CHRISTIAN SCIENCE PROPERTY.")

COMMENCE AT THE POINT OF INTERSECTION OF THE CENTERLINE OF "HENRY KING STANFORD DRIVE" AND THE NORTHWESTERLY RIGHT OF WAY LINE OF "PONCE DE LEON BLVD." (UNIVERSITY CONCOURSE), THE LOCATION OF WHICH IS MORE FULLY DESCRIBED ON SAID RECORDED PLAT OF

UNIVERSITY OF MIAMI



MAIN CAMPUS-CORAL GABLES, FLORIDA LEGAL DESCRIPTIONS AREAS I AND II AUGUST 14, 2018 (SUPERSEDES ALL PREVIOUS ISSUES)

"AMENDED PLAT PORTION OF MAIN CAMPUS UNIVERSITY OF MIAMI;" THENCE N39°40'30"E ALONG SAID CENTERLINE OF "HENRY KING STANFORD DRIVE" FOR 250.00 FEET TO A POINT OF INTERSECTION WITH THE CENTERLINE OF "AVE. LEVANTE" AS SHOWN ON SAID PLAT OF "AMENDED PLAT PORTION OF MAIN CAMPUS UNIVERSITY OF MIAMI;" THENCE S50°19'30"W ALONG SAID CENTERLINE OF "AVE. LEVANTE" AS SHOWN ON SAID PLAT OF "AMENDED PLAT PORTION OF MAIN CAMPUS UNIVERSITY OF MIAMI" FOR 171.01 FEET TO THE POINT OF BEGINNING OF THE HEREINAFTER DESCRIBED PARCEL OF LAND; THENCE CONTINUE S50°19'30"W ALONG SAID CENTERLINE OF "AVE. LEVANTE" FOR 94.34 FEET TO A POINT OF CURVATURE OF THE ARC OF A CIRCULAR CURVE CONCAVE TO THE NORTH; THENCE SOUTHWESTERLY, WESTERLY AND NORTHWESTERLY ALONG SAID CENTERLINE OF "AVE. LEVANTE" AND ALONG THE ARC OF SAID CURVE, HAVING A RADIUS OF 55.00 FEET AND A CENTRAL ANGLE OF 90°00'00" FOR 86.39 FEET TO A POINT OF INTERSECTION WITH THE CENTERLINE OF "PAVIA ST." AS SHOWN SAID PLAT OF "AMENDED PLAT PORTION OF MAIN CAMPUS UNIVERSITY OF MIAMI" AND THE POINT OF TANGENCY; THENCE N39°40'30"W ALONG SAID CENTERLINE OF "PAVIA ST." FOR 129.50 FEET; THENCE DEPARTING SAID CENTERLINE OF "PAVIA ST.", N50°19'30"E FOR 30.00 FEET TO A POINT OF INTERSECTION WITH THE NORTHEASTERLY RIGHT OF WAY LINE OF SAID "PAVIA ST.", WITH SAID POINT OF INTERSECTION ALSO BEING THE MOST WESTERLY CORNER OF THE CHRISTIAN SCIENCE PROPERTY; THENCE S39°40'30"E ALONG SAID NORTHEASTERLY RIGHT OF WAY LINE OF "PAVIA ST." AND THE SOUTHWESTERLY LINE OF THE CHRISTIAN SCIENCE PROPERTY FOR 129.50 FEET TO A POINT OF CURVATURE OF A CIRCULAR CURVE CONCAVE TO THE NORTH; THENCE SOUTHEASTERLY, EASTERLY AND NORTHEASTERLY ALONG SAID NORTHWESTERLY RIGHT OF WAY LINE OF "AVE. LEVANTE" AND THE SOUTHWESTERLY LINE OF THE CHRISTIAN SCIENCE PROPERTY AND THE ARC OF SAID CURVE, HAVING A RADIUS OF 25.00 FEET AND A CENTRAL ANGLE OF 90°00'00" FOR 39.27 FEET TO A POINT OF INTERSECTION WITH THE NORTHWESTERLY RIGHT OF WAY LINE OF SAID "AVE. LEVANTE" AND THE SOUTHEASTERLY LINE OF THE CHRISTIAN SCIENCE PROPERTY, THE SAME POINT OF INTERSECTION ALSO BEING THE POINT OF TANGENCY; THENCE N50°19'30"E ALONG SAID NORTHWESTERLY RIGHT OF WAY LINE OF "AVE. LEVANTE" AND THE SOUTHEASTERLY LINE OF THE CHRISTIAN SCIENCE PROPERTY FOR 94.34 FEET TO THE MOST EASTERLY CORNER OF THE CHRISTIAN SCIENCE PROPERTY; THENCE DEPARTING SAID NORTHWESTERLY RIGHT OF WAY LINE OF "AVE. LEVANTE" AND THE SOUTHEASTERLY LINE OF THE CHRISTIAN SCIENCE PROPERTY, S39°40'30"E FOR 30.00 FEET TO THE POINT OF BEGINNING.

THESE BEING THE SAME STRIPS OF LAND VACATED BY CORAL GABLES CITY ORDINANCE NUMBER 2011-03 ADOPTED BY THE CITY COMMISSION OF THE CITY OF CORAL GABLES ON JANUARY 25, 2011 AND RECORDED IN OFFICIAL RECORDS BOOK 27724 AT PAGE 2651 OF THE PUBLIC RECORDS OF MIAMIDADE COUNTY, FLORIDA.

SAID STRIPS OF LAND WERE FURTHER CONVEYED TO THE UNIVERSITY OF MIAMI BY THE TRUSTEES FOR THE CHRISTIAN SCIENCE ORGANIZATION, UNIVERSITY OF MIAMI, INC., PURSUANT TO THAT CERTAIN QUIT-CLAIM DEED RECORDED IN OFFICIAL RECORDS BOOK 27712 AT PAGE 3910 OF THE PUBLIC RECORDS OF MIAMI-DADE COUNTY, FLORIDA.

UNIVERSITY OF MIAMI



MAIN CAMPUS-CORAL GABLES, FLORIDA LEGAL DESCRIPTIONS AREAS I AND II AUGUST 14, 2018 (SUPERSEDES ALL PREVIOUS ISSUES)

PARCEL IV

THOSE PORTIONS OF "AVE. LEVANTE" AND "HENRY KING STANFORD DRIVE" ABUTTING PROPERTY OWNED BY THE FLORIDA BAPTIST CONVENTION, INC. AS RECORDED IN DEED BOOK 3826 AT PAGE 31 OF THE PUBLIC RECORDS OF DADE COUNTY (NOW MIAMI-DADE COUNTY), FLORIDA. (HEREINAFTER, "THE BAPTIST PROPERTY.")

COMMENCE AT THE POINT OF INTERSECTION OF THE CENTERLINE OF "HENRY KING STANFORD DRIVE" AND THE NORTHWESTERLY RIGHT OF WAY LINE OF "PONCE DE LEON BLVD." (UNIVERSITY CONCOURSE), THE LOCATION OF WHICH IS MORE FULLY DESCRIBED ON SAID RECORDED PLAT OF AMENDED PLAT PORTION OF MAIN CAMPUS UNIVERSITY OF MIAMI: THENCE N39°40'30"E ALONG SAID CENTERLINE OF "HENRY KING STANFORD DRIVE" FOR 250.00 FEET TO A POINT OF INTERSECTION WITH THE CENTERLINE OF "AVE. LEVANTE" AS SHOWN ON SAID PLAT OF "AMENDED PLAT PORTION OF MAIN CAMPUS UNIVERSITY OF MIAMI" WITH SAID POINT OF INTERSECTION ALSO BEING THE POINT OF BEGINNING OF THE HEREINAFTER DESCRIBED PARCEL OF LAND; THENCE S50°19'30"W ALONG SAID CENTERLINE OF "AVE. LEVANTE" AS SHOWN ON SAID PLAT OF "AMENDED PLAT PORTION OF MAIN CAMPUS UNIVERSITY OF MIAMI" FOR 171.01 FEET THENCE DEPARTING SAID CENTERLINE OF "AVE. LEVANTE", N39°40'30"W FOR 30.00 FEET TO A POINT OF INTERSECTION WITH THE NORTHWESTERLY RIGHT OF WAY LINE OF SAID "AVE. LEVANTE", THE SAME POINT OF INTERSECTION ALSO BEING THE MOST SOUTHERLY CORNER OF THE BAPTIST PROPERTY; THENCE N50°19'30"E ALONG SAID NORTHWESTERLY RIGHT OF WAY LINE OF "AVE. LEVANTE" AND THE SOUTHEASTERLY LINE OF THE BAPTIST PROPERTY FOR 94.34 FEET TO A POINT OF CURVATURE OF THE ARC OF A CIRCULAR CURVE CONCAVE TO THE WEST; THENCE NORTHEASTERLY, NORTHERLY AND NORTHWESTERLY ALONG SAID NORTHWESTERLY RIGHT OF WAY LINE OF "AVE. LEVANTE" AND THE SOUTHEASTERLY LINE OF THE BAPTIST PROPERTY AND THE ARC OF SAID CURVE, HAVING A RADIUS OF 25.00 FEET AND A CENTRAL ANGLE OF 93°29'10" FOR 40.79 FEET TO A POINT OF INTERSECTION WITH THE SOUTHWESTERLY RIGHT OF WAY LINE OF SAID "HENRY KING STANFORD DRIVE" AND THE NORTHEASTERLY LINE OF THE BAPTIST PROPERTY, THE SAME POINT OF INTERSECTION ALSO BEING A POINT OF COMPOUND CURVATURE OF THE ARC OF A CIRCULAR CURVE CONCAVE TO THE SOUTHWEST; THENCE NORTHWESTERLY ALONG SAID SOUTHWESTERLY RIGHT OF WAY LINE OF "HENRY KING STANFORD DRIVE" AND THE NORTHEASTERLY LINE OF THE BAPTIST PROPERTY AND ALONG THE ARC OF SAID CURVE, HAVING A RADIUS OF 929.52 FEET AND A CENTRAL ANGLE OF 07°57'45" FOR 129.18 FEET TO A POINT OF TERMINATION ALONG THE ARC OF SAID CURVE, WITH SAID POINT OF TERMINATION ALSO BEING THE MOST NORTHERLY CORNER OF THE BAPTIST PROPERTY; THENCE N38°52'35"E ALONG A LINE RADIAL TO THE LAST DESCRIBED CURVE FOR 50.00 FEET TO A POINT OF RADIAL INTERSECTION WITH THE CENTERLINE OF SAID "HENRY KING STANFORD DRIVE" AND WITH THE ARC OF A CIRCULAR CURVE CONCAVE TO THE SOUTHWEST; THENCE SOUTHEASTERLY ALONG SAID CENTERLINE OF "HENRY KING STANFORD DRIVE" AND THE ARC OF SAID CURVE, HAVING A RADIUS OF 979.52 FEET AND A CENTRAL ANGLE OF 11°26'55" FOR 195.72 FEET TO THE POINT OF BEGINNING.





THESE BEING THE SAME STRIPS OF LAND VACATED BY CORAL GABLES CITY ORDINANCE NUMBER 2011-03 ADOPTED BY THE CITY COMMISSION OF THE CITY OF CORAL GABLES ON JANUARY 25, 2011 AND RECORDED IN OFFICIAL RECORDS BOOK 27724 AT PAGE 2651 OF THE PUBLIC RECORDS OF MIAMIDADE COUNTY, FLORIDA.

SAID STRIPS OF LAND WERE FURTHER CONVEYED TO THE UNIVERSITY OF MIAMI BY THE FLORIDA BAPTIST CONVENTION, INC., PURSUANT TO THAT CERTAIN CORRECTIVE QUIT-CLAIM DEED RECORDED IN OFFICIAL RECORDS BOOK 27823 AT PAGE 4080 OF THE PUBLIC RECORDS OF MIAMI-DADE COUNTY, FLORIDA.

PARCEL V

PORTIONS OF "AVE. LEVANTE" AND "HENRY KING STANFORD DRIVE" ABUTTING PROPERTY OWNED BY THE DIOCESE OF SOUTHEAST FLORIDA, INC. AS RECORDED IN DEED BOOK 3815 AT PAGE 209 OF THE PUBLIC RECORDS OF DADE COUNTY (NOW MIAMI-DADE COUNTY), FLORIDA. (HEREINAFTER, "THE DIOCESE PROPERTY.")

COMMENCE AT THE POINT OF INTERSECTION OF THE CENTERLINE OF "HENRY KING STANFORD DRIVE" AND THE NORTHWESTERLY RIGHT OF WAY LINE OF "PONCE DE LEON BLVD." (UNIVERSITY CONCOURSE), THE LOCATION OF WHICH IS MORE FULLY DESCRIBED ON SAID RECORDED PLAT OF "AMENDED PLAT PORTION OF MAIN CAMPUS UNIVERSITY OF MIAMI;" THENCE N39°40'30"E ALONG SAID CENTERLINE OF "HENRY KING STANFORD" DRIVE FOR 120.00 FEET TO THE POINT OF BEGINNING OF THE HEREINAFTER DESCRIBED PARCEL OF LAND; THENCE DEPARTING SAID CENTERLINE OF "HENRY KING STANFORD DRIVE," S50°19'30"W FOR 50.00 FEET TO A POINT OF INTERSECTION WITH THE SOUTHWESTERLY RIGHT OF WAY LINE OF SAID "HENRY KING STANFORD DRIVE" AND THE MOST EASTERLY CORNER OF THE DIOCESE PROPERTY; THENCE N39°40'30"W ALONG SAID SOUTHWESTERLY RIGHT OF WAY LINE OF SAID "HENRY KING STANFORD DRIVE" AND THE NORTHEASTERLY LINE OF THE DIOCESE PROPERTY FOR 75.00 FEET TO A POINT OF CURVATURE OF A CIRCULAR CURVE CONCAVE TO THE SOUTH; THENCE NORTHWESTERLY, WESTERLY AND SOUTHWESTERLY ALONG SAID SOUTHWESTERLY RIGHT OF WAY LINE OF SAID "HENRY KING STANFORD DRIVE" AND THE NORTHEASTERLY LINE OF THE DIOCESE PROPERTY AND ALONG THE ARC OF SAID CURVE, HAVING A RADIUS OF 25.00 FEET AND A CENTRAL ANGLE OF 90°00'00" FOR 39.27 FEET TO A POINT OF INTERSECTION WITH THE SOUTHEASTERLY RIGHT OF WAY LINE OF "AVE. LEVANTE" AND THE NORTHWESTERLY LINE OF THE DIOCESE PROPERTY WITH SAID POINT OF INTERSECTION ALSO BEING THE POINT OF TANGENCY: THENCE S50°19'30"W ALONG SAID SOUTHEASTERLY RIGHT OF WAY LINE OF "AVE. LEVANTE" AND THE NORTHWESTERLY LINE OF THE DIOCESE PROPERTY FOR 179.55 FEET TO THE MOST WESTERLY CORNER OF THE DIOCESE PROPERTY; THENCE DEPARTING SAID SOUTHEASTERLY RIGHT OF WAY LINE OF "AVE. LEVANTE" AND THE NORTHWESTERLY LINE OF THE DIOCESE PROPERTY, N39°40'30"W FOR 30.00 FEET TO A POINT OF INTERSECTION WITH THE CENTERLINE OF SAID "AVE. LEVANTE": THENCE N50°19'30"E ALONG SAID CENTERLINE OF "AVE. LEVANTE" FOR 254.55 FEET TO A POINT OF INTERSECTION WITH THE CENTERLINE OF SAID "HENRY





KING STANFORD DRIVE"; THENCE S39°40'30"E ALONG SAID CENTERLINE OF "HENRY KING STANFORD DRIVE" FOR 130.00 FEET TO THE POINT OF BEGINNING.

THESE BEING THE SAME STRIPS OF LAND VACATED BY CORAL GABLES CITY ORDINANCE NUMBER 2011-03 ADOPTED BY THE CITY COMMISSION OF THE CITY OF CORAL GABLES ON JANUARY 25, 2011 AND RECORDED IN OFFICIAL RECORDS BOOK 27724 AT PAGE 2651 OF THE PUBLIC RECORDS OF MIAMIDADE COUNTY, FLORIDA.

SAID STRIPS OF LAND WERE FURTHER CONVEYED TO THE UNIVERSITY OF MIAMI BY THE DIOCESE OF SOUTHEAST FLORIDA, INC., PURSUANT TO THAT CERTAIN QUIT-CLAIM DEED RECORDED IN OFFICIAL RECORDS BOOK 27712 AT PAGE 3914 OF THE PUBLIC RECORDS OF MIAMI-DADE COUNTY, FLORIDA.

PARCEL VI

PORTIONS OF "HENRY KING STANFORD DRIVE" ABUTTING PROPERTY OWNED BY THE GREATER MIAMI HILLEL FOUNDATION, INC. AS RECORDED IN DEED BOOK 3803 AT PAGE 453 OF THE PUBLIC RECORDS OF DADE COUNTY (NOW MIAMI-DADE COUNTY), FLORIDA. (HEREINAFTER, "THE HILLEL PROPERTY.")

BEGIN AT THE POINT OF INTERSECTION OF THE CENTERLINE OF "HENRY KING STANFORD DRIVE" AND THE NORTHWESTERLY RIGHT OF WAY LINE OF "PONCE DE LEON BLVD." (UNIVERSITY CONCOURSE), THE LOCATION OF WHICH IS MORE FULLY DESCRIBED ON SAID RECORDED PLAT OF "AMENDED PLAT PORTION OF MAIN CAMPUS UNIVERSITY OF MIAMI;" THENCE \$50°19'30"E ALONG SAID NORTHWESTERLY RIGHT OF WAY LINE OF "PONCE DE LEON BLVD." (UNIVERSITY CONCOURSE) FOR 75.00 FEET TO A POINT OF INTERSECTION WITH THE SOUTHWESTERLY RIGHT OF WAY LINE OF SAID "HENRY KING STANFORD DRIVE" AND A POINT OF CUSP OF THE ARC OF A CIRCULAR CURVE CONCAVE TO THE WEST, WITH SAID POINT OF CUSP BEARING S39°40'30"E FROM THE CENTER OF SAID CURVE; THENCE NORTHEASTERLY, NORTHERLY AND NORTHWESTERLY ALONG THE ARC OF SAID SOUTHWESTERLY RIGHT OF WAY LINE OF "HENRY KING STANFORD DRIVE", THE NORTHEASTERLY LINE OF THE HILLEL PROPERTY AND THE ARC OF SAID CURVE, HAVING A RADIUS OF 25.00 FEET AND A CENTRAL ANGLE OF 90°00'00" FOR 39.27 FEET TO THE POINT OF TANGENCY; THENCE N39°40'30"W ALONG SAID SOUTHWESTERLY RIGHT OF WAY LINE OF "HENRY KING STANFORD DRIVE" AND THE NORTHEASTERLY LINE OF THE HILLEL PROPERTY FOR 95.00 FEET TO THE MOST NORTHERLY CORNER OF THE HILLEL PROPERTY; THENCE DEPARTING SAID SOUTHWESTERLY RIGHT OF WAY LINE OF "HENRY KING STANFORD DRIVE" AND THE NORTHEASTERLY LINE OF THE HILLEL PROPERTY, N50°19'30"E FOR 50.00 FEET TO A POINT OF INTERSECTION WITH SAID CENTERLINE OF "HENRY KING STANFORD DRIVE"; THENCE S39°40'30"E ALONG SAID CENTERLINE OF "HENRY KING STANFORD DRIVE" FOR 120.00 FEET TO THE POINT OF BEGINNING.

THIS BEING THE SAME STRIP OF LAND VACATED BY CORAL GABLES CITY ORDINANCE NUMBER 2011-03 ADOPTED BY THE CITY COMMISSION OF THE CITY OF CORAL GABLES ON JANUARY 25, 2011 AND RECORDED IN OFFICIAL RECORDS BOOK 27724 AT PAGE 2651 OF THE PUBLIC RECORDS OF MIAMIDADE COUNTY, FLORIDA. SAID STRIP OF LAND WAS FURTHER CONVEYED TO THE UNIVERSITY OF





MIAMI BY THE GREATER MIAMI HILLEL FOUNDATION, INC., PURSUANT TO THAT CERTAIN QUIT-CLAIM DEED RECORDED IN OFFICIAL RECORDS BOOK 27712 AT PAGE 3919 OF THE PUBLIC RECORDS OF MIAMI-DADE COUNTY, FLORIDA.

"HENRY KING STANFORD DRIVE" (REMAINDER)

A STRIP OF LAND SITUATE, LYING AND BEING IN SECTION 30, TOWNSHIP 54 SOUTH, RANGE 41 EAST, CITY OF CORAL GABLES, MIAMI-DADE COUNTY, FLORIDA, IDENTIFIED AS "HENRY KING STANFORD DRIVE", THE SAME AS MORE FULLY DESCRIBED AS "MILLER DRIVE" ON THE RECORDED PLAT OF "AMENDED PLAT PORTION OF MAIN CAMPUS UNIVERSITY OF MIAMI," ACCORDING TO THE PLAT THEREOF, AS RECORDED IN PLAT BOOK 46 AT PAGE 81 OF THE PUBLIC RECORDS OF DADE COUNTY (NOW MIAMI-DADE COUNTY), FLORIDA, BEING BUTTED AND BOUNDED AS FOLLOWS, VIZ.:

ON THE SOUTH: BY THE NORTHERLY RIGHT OF WAY LINE OF "PONCE DE LEON BLVD." (UNIVERSITY CONCOURSE) AS SHOWN ON SAID RECORDED PLAT OF "AMENDED PLAT PORTION OF MAIN CAMPUS UNIVERSITY OF MIAMI."

ON THE WEST: BY THE WESTERLY RIGHT OF WAY LINE OF SAID "HENRY KING STANFORD DRIVE" (MILLER DRIVE) AS SHOWN ON SAID RECORDED PLAT OF "AMENDED PLAT PORTION OF MAIN CAMPUS UNIVERSITY OF MIAMI," AS WELL AS THE RECORDED PLAT OF "SECOND AMENDED PLAT PORTION OF MAIN CAMPUS UNIVERSITY OF MIAMI," ACCORDING TO THE PLAT THEREOF, AS RECORDED IN PLAT BOOK 77 AT PAGE 66 OF THE PUBLIC RECORDS OF DADE COUNTY (NOW MIAMI-DADE COUNTY), FLORIDA.

ON THE NORTH: BY THE RIGHT OF WAY LINE OF SAID "HENRY KING STANFORD DRIVE" (MILLER DRIVE) AS SHOWN ON SAID RECORDED PLAT OF "AMENDED PLAT PORTION OF MAIN CAMPUS UNIVERSITY OF MIAMI," AS WELL AS ON THE RECORDED PLAT OF "SECOND AMENDED PLAT PORTION OF MAIN CAMPUS UNIVERSITY OF MIAMI."

ON THE EAST: BY THE EASTERLY RIGHT OF WAY LINE OF SAID "HENRY KING STANFORD DRIVE" AS SHOWN ON SAID RECORDED PLAT OF "AMENDED PLAT PORTION OF MAIN CAMPUS UNIVERSITY OF MIAMI," AS WELL AS ON THE RECORDED PLAT OF "SECOND AMENDED PLAT PORTION OF MAIN CAMPUS UNIVERSITY OF MIAMI."

LESS THEREFROM:

THOSE PORTIONS OF THE PARCELS IDENTIFIED AS PARCELS I, IV, V AND VI RESPECTIVELY, THAT LIE WITHIN THE BOUNDARIES OF "HENRY KING STANFORD DRIVE" AS DESCRIBED ABOVE.

THIS BEING THE SAME STRIP OF LAND VACATED BY CORAL GABLES CITY ORDINANCE NUMBER 2011-03 ADOPTED BY THE CITY COMMISSION OF THE CITY OF CORAL GABLES ON JANUARY 25, 2011 AND RECORDED IN OFFICIAL RECORDS BOOK 27724 AT PAGE 2651 OF THE PUBLIC RECORDS OF MIAMIDADE COUNTY, FLORIDA.





"HENRY KING STANFORD DRIVE" (AS REPLATTED)

A PARCEL OF LAND SITUATE, LYING AND BEING IN SECTION 30, TOWNSHIP 54 SOUTH, RANGE 41 EAST, CITY OF CORAL GABLES, MIAMI-DADE COUNTY, FLORIDA, IDENTIFIED AS BEING A PORTION OF "HENRY KING STANFORD DRIVE", THE SAME AS MORE FULLY DESCRIBED AS ALL OF TRACT "D" OF "SECOND AMENDED PLAT PORTION OF MAIN CAMPUS UNIVERSITY OF MIAMI," ACCORDING TO THE PLAT THEREOF, AS RECORDED IN PLAT BOOK 77 AT PAGE 66 OF THE PUBLIC RECORDS OF DADE COUNTY (NOW MIAMI-DADE COUNTY), FLORIDA.

THIS BEING THE SAME PARCEL OF LAND VACATED BY CORAL GABLES CITY ORDINANCE NUMBER 2011-03 ADOPTED BY THE CITY COMMISSION OF THE CITY OF CORAL GABLES ON JANUARY 25, 2011 AND RECORDED IN OFFICIAL RECORDS BOOK 27724 AT PAGE 2651 OF THE PUBLIC RECORDS OF MIAMIDADE COUNTY, FLORIDA.

"AVE. LEVANTE" AND "PAVIA ST."

THOSE STRIPS OF LAND SITUATE, LYING AND BEING IN SECTION 30, TOWNSHIP 54 SOUTH, RANGE 41 EAST, CITY OF CORAL GABLES, MIAMI-DADE COUNTY, FLORIDA, IDENTIFIED AS "AVE. LEVANTE" AND "PAVIA ST.", THE SAME AS MORE FULLY DESCRIBED ON THE RECORDED PLAT OF "AMENDED PLAT PORTION OF MAIN CAMPUS UNIVERSITY OF MIAMI," ACCORDING TO THE PLAT THEREOF, AS RECORDED IN PLAT BOOK 46 AT PAGE 81 AND THE RECORDED PLAT OF "REVISED PLAT OF CORAL GABLES RIVIERA SECTION PART 7," ACCORDING TO THE PLAT THEREOF, AS RECORDED IN PLAT BOOK 28 AT PAGE 45, BOTH OF THE PUBLIC RECORDS OF DADE COUNTY (NOW MIAMI-DADE COUNTY), FLORIDA, BEING BUTTED AND BOUNDED AS FOLLOWS, VIZ.:

ON THE NORTH: BY THE SOUTHERLY RIGHT OF WAY LINE OF "GEO. E. MERRICK ST." AS SHOWN ON SAID RECORDED PLAT OF "AMENDED PLAT PORTION OF MAIN CAMPUS UNIVERSITY OF MIAMI."

ON THE EAST AND NORTH: BY THE SOUTHWESTERLY RIGHT OF WAY LINE OF SAID "PAVIA ST." AS SHOWN ON SAID RECORDED PLATS OF "AMENDED PLAT PORTION OF MAIN CAMPUS UNIVERSITY OF MIAMI" AND "REVISED PLAT OF CORAL GABLES RIVIERA SECTION PART 7," TOGETHER WITH THE NORTHWESTERLY RIGHT OF WAY LINE OF "AVE. LEVANTE" AND THE SOUTHWESTERLY RIGHT OF WAY LINE OF "HENRY KING STANFORD DRIVE" (MILLER DRIVE) AS SHOWN ON SAID RECORDED PLAT OF "AMENDED PLAT PORTION OF MAIN CAMPUS UNIVERSITY OF MIAMI."

ON THE SOUTH: BY THE SOUTHEASTERLY RIGHT OF WAY LINE OF SAID "AVE. LEVANTE" AS SHOWN ON SAID RECORDED PLAT OF "AMENDED PLAT PORTION OF MAIN CAMPUS UNIVERSITY OF MIAMI."

ON THE WEST: BY THE SOUTHWESTERLY RIGHT OF WAY LINE OF "PAVIA ST." AS SHOWN ON SAID RECORDED PLAT OF "AMENDED PLAT PORTION OF MAIN CAMPUS UNIVERSITY OF MIAMI."

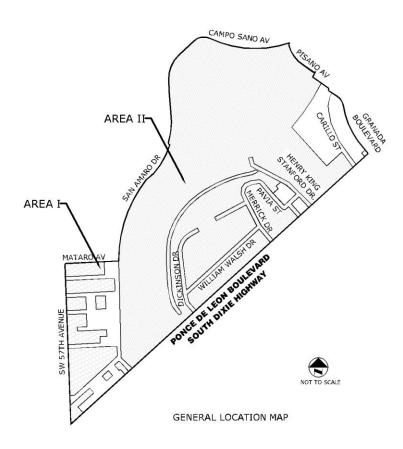


LESS THEREFROM:

THOSE PORTIONS OF THE PARCELS IDENTIFIED AS PARCELS II, III, IV AND V RESPECTIVELY, THAT LIE WITHIN THE BOUNDARIES OF "PAVIA ST." AND "AVE. LEVANTE" AS DESCRIBED ABOVE.

THESE BEING THE SAME STRIPS OF LAND VACATED BY CORAL GABLES CITY ORDINANCE NUMBER 2011-03 ADOPTED BY THE CITY COMMISSION OF THE CITY OF CORAL GABLES ON JANUARY 25, 2011 AND RECORDED IN OFFICIAL RECORDS BOOK 27724 AT PAGE 2651 OF THE PUBLIC RECORDS OF MIAMIDADE COUNTY, FLORIDA.

SAID STRIPS, LOTS, PIECES OR PARCELS OF LAND AS DESCRIBED WITHIN THE ABOVE TWO (2) DESIGNATED AREAS I AND II CONTAINING 240.61 ACRES, MORE OR LESS, BY CALCULATION.





City of Coral Gables Planning Division Application

305.460.5211

planning@coralgables.com

www.coralgables.com

Application request

| _ | | ty owner(s) request City of Coral Gables | consideration and review of the | | | | | | | | | | | | | |
|---|--|--|---------------------------------|--|--|--|--|--|--|--|--|--|--|--|--|--|
| • | ication(s) (please check all that | apply): | | | | | | | | | | | | | | |
| | ent and Vacations | | | | | | | | | | | | | | | |
| Annexation | | | | | | | | | | | | | | | | |
| | | Design Special Locational Site Plan | | | | | | | | | | | | | | |
| | isive Plan Map Amendment - Sr | | | | | | | | | | | | | | | |
| • | ☐ Comprehensive Plan Map Amendment - Large Scale ☐ Comprehensive Plan Text Amendment ☐ Conditional Use - Administrative Review | | | | | | | | | | | | | | | |
| | | | | | | | | | | | | | | | | |
| | | | | | | | | | | | | | | | | |
| | ☐ Conditional Use without Site Plan | | | | | | | | | | | | | | | |
| □ Conditional Use with Site Plan □ Development Agreement □ Development of Regional Impact □ Development of Regional Impact - Notice of Proposed Change | | | | | | | | | | | | | | | | |
| | | | | | | | | Mixed Use Site Plan | | | | | | | | |
| | | | | | | | | ☐ Planned Area Development Designation and Site Plan ☐ Planned Area Development Major Amendment ☐ Restrictive Covenants and/or Easements ☐ Site Plan | | | | | | | | |
| | | | | | | | | | | | | | | | | |
| _ | Review for a Tentative Plat and | | | | | | | | | | | | | | | |
| ☐ Transfer of | Development Rights Receiving | Site Plan | | | | | | | | | | | | | | |
| University C | Campus District Modification to | the Adopted Campus Master Plan | | | | | | | | | | | | | | |
| ☐ Zoning Code Map Amendment | | | | | | | | | | | | | | | | |
| ☐ Zoning Code Text Amendment | | | | | | | | | | | | | | | | |
| Other: | | | | | | | | | | | | | | | | |
| | | | | | | | | | | | | | | | | |
| General | information | | | | | | | | | | | | | | | |
| | | | | | | | | | | | | | | | | |
| Street address | of the subject property: | | | | | | | | | | | | | | | |
| Property/project name: | | | | | | | | | | | | | | | | |
| Legal description | on: Lot(s) | | | | | | | | | | | | | | | |
| Block(s)Section (s) | | | | | | | | | | | | | | | | |
| | | | | | | | | | | | | | | | | |
| Property owne | er(s): | | | | | | | | | | | | | | | |
| Property owne | er(s) mailing address: | | | | | | | | | | | | | | | |
| Telephone: | Business | Fax | | | | | | | | | | | | | | |
| | Other | Email | @ | | | | | | | | | | | | | |
| | | | | | | | | | | | | | | | | |



City of Coral Gables Planning Division Application

| Applicant(s)/ | agent(s): | | | |
|---------------------------------------|--|---|---|---|
| Applicant(s)/ | agent(s) mailing address: | | | |
| Telephone: | | | | |
| reiepiionei | | | | |
| Proper | ty information | | | |
| Current land | use classification(s): | | | |
| Current zonir | ng classification(s): | | | |
| Proposed lan | d use classification(s) (if a | oplicable): | | |
| | | | | |
| 110p03cu 201 | mig classification(s) (if up) | ,,,,,,,,,,,,,,,,,,,,,,,,,,,,,,,,,,,,,, | | |
| Suppor | ting informatio | on (to be com | pleted by Pla | nning Staff) |
| information n Handbook, Se | necessary to be filed with the | ne application(s). Pleason of each item. If nec | e refer to the Planning essary, attach addition | plication submittal to determine the Divison Development Review Process al sheets to application. The Planning entire review process. |
| ☐ Annexatio ☐ Applicatio ☐ Applicatio | providing for property own on supporting materials. In fees. In representation and cont | · | | |
| Building fl | ıral/building elevations. | nt justification (See Le | ter of Intent) | |
| · | ensive Plan analysis. | ine justification. (See Le | ter or intent, | |
| ☐ Concurrer | ncy impact statement. | | | |
| Encroachr | • | | | |
| | ental assessment. ontextual study and/or his | torical significance doto | rmination | |
| Landscape | | torical significance dete | mination. | |
| Lighting pl | • | | | |
| | nodel and/or 3D computer | r model. | | |
| ☐ City of Cor | ral Gables Annual Registra | tion Application and Iss | ue Application Lobbyis | st forms. (See Exhibit 3) |
| | es, resolutions, covenants, | development agreeme | nts, etc. previously gra | nted for the property. |
| Parking st | • | | | |
| | ohs of property, adjacent ι | ises and/or streetscape | . (See Exhibit 4) | |
| ☐ Plat. | um ou and lacal december. | n /Caa E little El | | |
| | survey and legal descriptio | II. (See Exhibit 5) | | |



City of Coral Gables Planning Division Application

| Property survey and legal description. |
|---|
| ☐ Public Realm Improvements Plan for mixed use projects. |
| ☐ Public school preliminary concurrency analysis (residential land use/zoning applications only). |
| ☐ Sign master plan. |
| ☐ Site plan and supporting information. |
| ☐ Statement of use and/or cover letter. |
| ☐ Streetscape master plan. |
| ☐ Traffic accumulation assessment. |
| ☐ Traffic impact statement. |
| ☐ Traffic impact study. |
| ☐ Traffic stacking analysis. |
| ☐ Utilities consent. |
| ☐ Utilities location plan. |
| ☐ Vegetation survey. |
| ☐ Video of the subject property. |
| ☐ Warranty Deed. |
| ☐ Zoning Analysis (Preliminary). |
| ☐ Zoning Code text amendment justification. (See Letter of Intent) |
| Other: |

Application submittal requirements

- 1. Hard copies. The number of application binders to be submitted shall be determined by Staff at the preapplication meeting. The application shall include all the items identified in the preapplication meeting.
- 2. Digital media copy. One (1) thumb-drive of the entire application including all items identified in the Preapplication Conference. Each document shall be separated into PDF files (i.e., application; site plan, landscape plan; etc.). Please include a "Table of Contents" identifying all PDF file name(s). Each PDF file size shall not exceed 10 MB.

Applicant/agent/property owner affirmation and consent

(I) (We) affirm and certify to all of the following:

- 1. Submission of the following:
 - a. Warranty deed/tax record as proof of ownership for all properties considered as a part of the application request; or
 - b. Authorized as the applicant(s)/agent(s) identified herein to file this application and act on behalf of all current property owner(s) and modify any valid City of Coral Gables entitlements in effect during the entire review process.
- 2. This request, application, application supporting materials and all future supporting materials complies with all provisions and regulations of the Zoning Code, Comprehensive Land Use Plan and Code of Ordinances of the City of Coral Gables unless identified and approved as a part of this application request or other previously approved applications. Applicant understands that any violation of these provisions renders the application invalid.
- 3. That all the information contained in this application and all documentation submitted herewith is true to the best of (my) (our) knowledge and belief.
- 4. Understand that the application, all attachments and fees become a part of the official records of the City of Coral Gables and are not returnable.



City of Coral Gables Planning Division Application

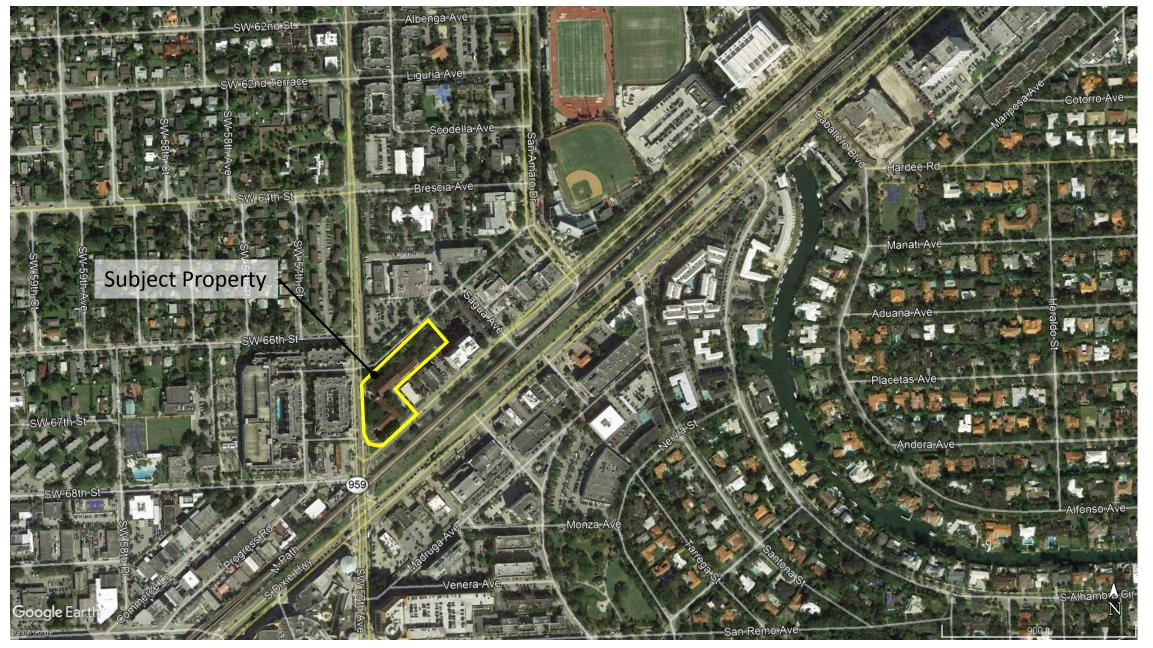
- 5. Failure to provide the information necessary pursuant to the established time frames included but not limited to application submittal, submission of revised documents, etc. for review by City Staff and the designated reviewing entity may cause application to be deferred without further review until such time the requested information is submitted.
- 6. All representatives of the application have registered with and completed lobbyist forms for the City of Coral Gables City Clerk's office.
- 7. Understand that under Florida Law, all the information submitted as part of the application are public records.
- 8. Additional costs in addition to the application fees may be assessed associated with the review of applications by the City. These are costs that may be incurred by the applicant due to consultant fees paid by City to review the application. The types of reviews that could be conducted may include but are not limited to the following: property appraisals; traffic impact analyses; vegetation/environmental assessments; archeological/historic assessments; market studies; engineering studies or reports; and legal fees. Such fees will be assessed upon finalization of the City application review.

| Property owner(s) signature(s): | | Property owner(s) print name: | | |
|--|----------------------|-------------------------------|-------------------------------|--|
| | | 200 200 20 200 | y of Miami | |
| | | Jessica Br | | |
| | | Vice-Pres | Operations & Planning | |
| Property owner(s) signature(s) | | | | |
| Property owner(s) signature(s): | | Property C | owner(s) print name: | |
| Property owner(s) signature(s): | - | Property o | owner(s) print name: | |
| | | | | |
| | | | | |
| , | | | | |
| Address: 1535 Levante Ave. | | | | |
| Coral Gables, FL 33146 | | | | |
| | | | * | |
| Telephone: 305.284.5660 | Fax: | | Email: jbrumley@miami.edu | |
| | NOTARIZ | ATION | | |
| STATE OF FLORIDA/COUNTY OF | | | | |
| The foregoing instrument was acknowled | ged before me this | 29 day | of aug 2018 by ESSICA BRUMLEY | |
| The foregoing instrument was acknowledged before me this 29 day of Quy 2018 by ESSICA BRUMLEY (Signature of Notary Public - State of Florida) | | | | |
| Camela Celle | | | | |
| Camelo Celle | | | | |
| CAMILLE CILLI | | | | |
| Notary Public - State of Florida Commission # FF 964718 | | | | |
| My Comm. Expires Jun 1 | 9, 2020 | | | |
| Bonded through National Nota | ary Assn. | | | |
| (Print, Type or Stamp Commissioned Nan | ne of Notary Public) | | | |
| Personally Known OR Produced Identification; Type of Identification Produced | | | | |



City of Coral Gables Planning Division Application

| Contract Purchaser(s) Signature: | | Contract Purchaser(s) Print Name: | | |
|--|---------|--|-----------------------------|--|
| Contract Purchaser(s) Signature: | | Contract Purchaser(s) Print Name: | | |
| Address: | | | | |
| Telephone: | Fax: | | Email: | |
| | NOTARIZ | ATION | 1 | |
| STATE OF FLORIDA/COUNTY OF The foregoing instrument was acknowled (Signature of Notary Public - State of Flori | _ | day | y of by | |
| (Print, Type or Stamp Commissioned Nar ☐ Personally Known OR ☐ Produced Id | | Identificatio | ion Produced | |
| Applicant(s)/Agent(s) Signature: | | Applicant(s)/Agent(s) Print Name: Jeffrey Bass Shubin & Bass | | |
| Address: 46 SW 1st Street, 3rd Floor Miami, FL 33130 | | | | |
| Telephone: 305-381-6060 | Fax: | | Email: jbass@shubinbass.com | |
| STATE OF FLORIDA/COUNTY OF The foregoing instrument was acknowled (Signature of Notary Public - State of Flori | rida) | | y of by | |
| Personally Known OR Produced Ic | | dentificati | ion Produced | |



Aerial

August 28, 2018

Planning Division Application

Re: 6500 Red Road (fka United Methodist Church)

Comprehensive Plan Future Land Use Map Amendment

Zoning Code Text Amendment Zoning Map Amendment

Development Agreement Amendment

Owner

University of Miami 1535 Levante Avenue, Suite 205 Coral Gables, Florida 33146

Contact: Jessica Brumley

Title: Vice-President, Facilities Operations & Planning

Telephone: 305-284-5660

Email: <u>jbrumley@miami.edu</u>

Contact: Janet Gavarrete

Title: Associate Vice-President, Campus Planning and Development

Telephone: 305-284-2105

Email: jgavarrete@miami.edu

Contact: Robert Vale

Title: Assistant General Counsel

Telephone: 305-284-2700 Email: rvale@miami.edu

Contact: Alicia Corral
Title: Campus Planner
Telephone: 305-284-8083

Email: <u>acorral@miami.edu</u>

Applicant

Jeffrey Bass Shubin and Bass 46 SW 1st St., 3rd Floor Miami, FL 33130 305-381-6060 jbass@shubinbass.com



CITY OF CORAL GABLES 18 AUG 22 AM 11: 10 LOBBYIST ANNUAL REGISTRATION APPLICATION FOR EACH PRINCIPAL REPRESENTED

| mmissioners, City Attorney, Outy/Assistant City Attorney(s) Deputy, Police Major or Chie bard, Committee Members, or a approval, disapproval, adoption, resolution, action or decision mendation of the City Comm | City Manager, City Clerk, Assistant City, Heads or Directors of Departments, and of, Fire Major or Chief, Building and Zonany other City Official or staff. ion, repeal, passage, defeat or modification of the City Commission; or any action hission, any Board, Committee or City Official Off |
|---|--|
| uty/Assistant City Attorney(s) Deputy, Police Major or Chie bard, Committee Members, or a approval, disapproval, adopti resolution, action or decision mendation of the City Comm | of, Heads or Directors of Departments, and of, Fire Major or Chief, Building and Zonary other City Official or staff. ion, repeal, passage, defeat or modification of the City Commission; or any action |
| , resolution, action or decision mendation of the City Comm | n of the City Commission; or any action |
| VOLUME TO THE PROPERTY OF THE | |
| IOII I DE DEGUIDES SO | |
| OU ARE REQUIRED TO I | REGISTER AS A LOBBYIST: |
| net Gavarrete | /jgavarrete@miami.edu |
| iversity of Miami | EMAIL ADDRESS |
| 284-6728 | |
| | al Gables, FL 33146 |
| CITY, ST | ATE ZIP CODE |
| ssional relationship you have | with any current member of the City |
| | |
| COMPANY NAME, IF AP | PLICABLE |
| | essional relationship you have |



ANNUAL REPORT: On October 1st of each year, you are required to submit to the City elerking and statehien Under oath listing all lobbying expenditures in excess of \$25.00 for the preceding calendar year. A statement is not required to be filed if there were no expenditures.

LOBBYIST ISSUE APLICATION: Prior to lobbying for a specific issue, you are required to fill out a Lobbyist Issue Application form with the Office of the City Clerk; stating under oath, your name, business address, the name of each principal who employed you to lobby, and the specific issue on which you wish to lobby.

NOTICE OF WITHDRAWAL: If you discontinue representing a particular client, a notice of withdrawal is required to be filed with the City Clerk.

| ANNUAL LOBBYIST REGISTRATION FEE: This Registration must be on file in the Office of the City Clerk prior to The filing of an Issue Application to lobby on a specific issue, and payment of a \$250.00 Lobbyist Registration Fee is required. |
|--|
| I Jane Gavarde hereby swear or affirm under penalty of per- Print Name of Lobbyist jury that I have read the provisions of the City of Coral Gables Ordinance 2006- |
| 11, governing Lobbying and that all of the facts contained in this Registration |
| Application are true and that I agree to pay the \$250.00 Annual Lobbyist Regis- |
| tration Fee. Signature of Lobbyist |
| STATE OF FLORIDA) COUNTY OF MIAMI-) DADE |
| BEFORE ME personally appeared <u>Janet Gauarret</u> to me well known and known to me to be the person described in and who executed the foregoing instrument, and acknowledged to and before me that he/she executed said instrument for the purposes therein expressed. |
| Personally Known CAMILLE CILLI Notary Public - State of Florida Commission # FF 964718 Camille Cilli Commission # FF 964718 |
| My Comm. Expires Jun 19, 2020 Bonded through National Notary Assn. Date: |
| Fee Waived for Not-for-Profit Organizations (documentary proof attached.) FL. ID#: |
| For Office Use Only |
| Data Entry Date:, 20 Entered By: |
| |



CITY OF CORAL GABLES RECEIVED BY THE OFFICE OF THE CITY CLERK

CITY OF CORAL GABINES AUG 22 AM ||: |0 LOBBYIST ISSUE APPLICATION

| | | REGISTRATION #:_ | \$1. 5. | * | |
|--|---|--|------------------------------------|---|--|
| HAVE YOU BEEN RETA | AINED TO | LOBBY ANY OF THE | FOLLOWING | FOR THE STATE | D PURPOSE? |
| CITY OFFICIALS: | Manage their As | City Commissioners, Citr(s), Deputy/Assistant Citr(sistant or Deputy, Police ectors, Board/Committee | ty Attorney(s), Major or Chief, | Heads or Directors of Fire Major or Chief | of Departments, and Building and Zon- |
| FOR THIS PURPOSE: | To encourage the passage, defeat or modification of any ordinance, resolution, action or decision of the City Commission; or any action, decision or recommendation of any Board, Committee or City Official. | | | | |
| IF THE FOREGOING A FILE THE FOLLOWING ADDRESSED. ISSUE I REGISTRATION DOCU | G INFORM FEE: NO | MATION, UNDER OAT CHARGE, PROVIDING | rh, with th | IE CITY CLERK | FOR EACH ISSUE |
| Print Your Name and Emai | l Address: | Janet Gavarrete | OBBYIST | /jgavarrete EMAIL | e@miami.edu |
| Print Your Business Name: | | University of Mia | mi | | |
| Business Telephone Numbe | er: | 305-284-6728 | | | = |
| Business Address: | e. | 1535 Levante Av | ∕e., Coral G | Sables, FL 3314 CITY, STATE | ZIP CODE |
| Corporation, Partnership, or | r Trust Rep | resented: | | | |
| Principal Name: Unive | _ | | | | |
| Principal Address: 1535 | | | 33146 T | elephone Number: | <u>305-284-808</u> 3 |
| ISSUE: Describe in detail, plication is require | | | e specific issue | on which you will lo | bby: (Separate Ap- |
| 6500 Red Re | oad - Land | d Use applications | | | |
| | | - | | | |
| | | | | | |

CITY OF CORAL GABLES
RECEIVED BY THE
OFFICE OF THE CITY CLERK

| 10 | Tanet Gava | nete her | eby swear or a | 2018 AUG ffirm under pena | 22 AM : (|) |
|---|--|---|---|--------------------------------------|----------------------------------|---|
| jur | Print Name of Lobbying that all the fact | | | n | | |
| tha | at these requireme | nts are in complia | nce with the pro | ovisions of the Cit | ty of Coral | |
| Ga | ables Ordinance | No. 2006-11 | (06/06/2006); | Ordinance No. | 2017-44 | |
| (12 | 2/05/2017); gover | ning Lobbying. | | | Vi . | |
| Si | gnature of Lobby | ist | <u>.</u> | 8/2/1 Date | 12018 | |
| STATE OF FLORI | IDA) | | | | | |
| COUNTY OF MIA | AMI-) | | | j. | | |
| BEFORE ME personal described in and what strument for the put | ho executed the fo | regoing instrumer | RRETE to | o me well known edged to and befo | and known to more me that he/sho | e to be the person e executed said in- |
| WITNESS my Han | nd and Official Sea | al this augus | st 21, 2 | 2018 | | |
| Personally K | Cnown | | | Camelle | Celle | |
| Produced ID | WALL AND THE STREET | CAMILLE CI Notary Public - Stat Commission # Fi My Comm. Expires J Bonded through Nationa | e of Florida F 964718 un 19, 2020 | ry Public of Florida | | ž |
| | | For | Office Use On | ly | | |
| Data Entry Date: | ,20_ | | | Entered | By: | |
| Annual Fees Waive | ed for Not-for-Pro | fit Organizations (| (documentary p | roof attached.) | | :4 |
| FL ID #: | | | | | | 10 |





2018 AUG 22 AM 11: 09

CITY OF CORAL GABLES LOBBYIST ANNUAL REGISTRATION APPLICATION FOR EACH PRINCIPAL REPRESENTED

REGISTRATION #: HAVE YOU BEEN RETAINED TO LOBBY ANY OF THE FOLLOWING FOR THE STATED PURPOSE? CITY OFFICIALS: Mayor, City Commissioners, City Attorney, City Manager, City Clerk, Assistant City Manager(s), Deputy/Assistant City Attorney(s), Heads or Directors of Departments, and their Assistant or Deputy, Police Major or Chief, Fire Major or Chief, Building and Zoning Inspectors Board, Committee Members, or any other City Official or staff. FOR THIS PURPOSE: To encourage the approval, disapproval, adoption, repeal, passage, defeat or modification of any ordinance, resolution, action or decision of the City Commission; or any action, decision or recommendation of the City Commission, any Board, Committee or City Official. IF THE FOREGOING APPLIES TO YOU, YOU ARE REQUIRED TO REGISTER AS A LOBBYIST: Print Your Name and Email Address: Print Your Business Name, if applicable: Business Telephone Number: **Business Address** Federal ID#: State the extent of any business or professional relationship you have with any current member of the City Commission. PRINCIPAL REPRESENTED: COMPANY NAME, IF APPLICABLE NAME

BUSINESS ADDRESS_____ TELEPHONE NO.: _____

ANNUAL REPORT: On October 1st of each year, you are required to submit to the City Clerk a signed statement under oath listing all lobbying expenditures in excess of \$25.00 for the preceding [1] in the preceding [2] Assessment is not required to be filed if there were no expenditures.

LOBBYIST ISSUE APLICATION: Prior to lobbying for a specific issue, you are required to fill out a Lobbyist Issue Application form with the Office of the City Clerk; stating under oath, your name, business address, the name of each principal who employed you to lobby, and the specific issue on which you wish to lobby.

NOTICE OF WITHDRAWAL: If you discontinue representing a particular client, a notice of withdrawal is required to be filed with the City Clerk.

ANNUAL LOBBYIST REGISTRATION FEE: This Registration must be on file in the Office of the City Clerk prior to The filing of an Issue Application to lobby on a specific issue, and payment of a \$250.00 Lobbyist Registration Fee is required.

| required. | 11 2 17 1-1-1 1-1 1-1 1-1 1-1 1-1 1-1 1-1 1- |
|------------------|---|
| | hereby swear or affirm under penalty of per- Print Name of Lobbyist ury that I have read the provisions of the City of Coral Gables Ordinance 2006- |
| 1 | 1, governing Lobbying and that all of the facts contained in this Registration |
| A | Application are true and that I agree to pay the \$250.00 Annual Lobbyist Regis- |
| t | ration Fee. |
| | Signature of Lobbyist |
| STATE OF FLO | RIDA) |
| COUNTY OF MEDADE | IAMI-) |
| | Dalack IN No la |

BEFORE ME personally appeared Month of the person to me well known and known to me to be the person described in and who executed the foregoing instrument, and acknowledged to and before me that he/she executed said instrument for the numoses therein expressed

| ≠ Personally Known | LORI DURHAM / Notary Public - State of Florida Commission # FF 996496 Notary Public Sen 24 2020 Votary Public | Dehr |
|----------------------------|---|----------|
| Produced ID | Bonded through National Notary Assn. State of Florida | |
| \$250.00 Fee Paid | Received By | Date: |
| Fee Waived for Not-for-Pro | ofit Organizations (documentary proof attached.) | FL. ID#: |

| | | | For Office Use Only |
|------------------|------|---------|---------------------|
| Data Entry Date: | , 20 | <u></u> | Entered By: |



CITY OF CORAL GABLES RECEIVED BY THE OFFICE OF THE CITY GLERK

CITY OF CORAL GARLESG 22 AM II: 09 LOBBYIST ISSUE APPLICATION

| 4 | REGISTRATION #: |
|--|---|
| HAVE YOU BEEN RET | AINED TO LOBBY ANY OF THE FOLLOWING FOR THE STATED PURPOSE? |
| CITY OFFICIALS: | Mayor, City Commissioners, City Attorney, City Manager, City Clerk, Assistant City Manager(s), Deputy/Assistant City Attorney(s), Heads or Directors of Departments, and their Assistant or Deputy, Police Major or Chief, Fire Major or Chief, Building and Zoning Inspectors, Board/Committee Members, or any City Official or staff. |
| FOR THIS PURPOSE: | To encourage the passage, defeat or modification of any ordinance, resolution, action or decision of the City Commission; or any action, decision or recommendation of any Board, Committee or City Official. |
| FILE THE FOLLOWIN | APPLIES TO YOU, YOU ARE REQUIRED TO REGISTER AS A LOBBYIST AND TO IG INFORMATION, UNDER OATH, WITH THE CITY CLERK FOR EACH ISSUE FEE: NO CHARGE, PROVIDING YOU HAVE A CURRENT ANNUAL LOBBYIST UMENT ON FILE. |
| Print Your Name and Ema | il Address: Robert W. Vale rvaled miami. edu LOBBYIST EMAIL ADDRESS |
| Print Your Business Name | (/-° · · · · · · · · · · · · · · · · · · · |
| Business Telephone Numb | er: 305-284-2700 |
| Business Address: | 1320 S. Dixie Hwy. # 1250, Coral Gables, FL 33140 ADDRESS CITY, STATE ZIP CODE |
| Corporation, Partnership, o | r Trust Represented: |
| Principal Name: | |
| Principal Address: | Telephone Number: |
| ISSUE: Describe in detail, plication is requir | including address, if applicable, of the specific issue on which you will lobby: (Separate Apped for each specific issue) |
| | |

CITY OF CORAL GABLES RECEIVED BY THE OFFICE OF THE CITY CLERK

| OFFICE OF THE CITY CLERK |
|--|
| Print Name of Lobbyist hereby swear or affirm until hereby swear or affirm |
| jury that all the facts contained in this Application are true and that I am aware |
| that these requirements are in compliance with the provisions of the City of Coral |
| Gables Ordinance No. 2006-11 (06/06/2006); Ordinance No. 2017-44 |
| (12/05/2017); governing Lobbying. |
| Signature of Lobbyist Date |
| STATE OF FLORIDA) |
| COUNTY OF MIAMI-) DADE |
| BEFORE ME personally appeared to me well known and known to me to be the person described in and who executed the foregoing instrument, and acknowledged to and before me that he/she executed said instrument for the purposes therein expressed. |
| WITNESS my Hand and Official Seal this 20th day of Argut, 2018 X Personally Known Lai Muha |
| Y Personally Known Foi When |
| Produced ID LORI DURHAM Notary Public State of Florida Commission # FF 996496 My Comm. Expires Sep 24, 2020 Bonded through National Notary Assn. |
| For Office Use Only |
| Data Entry Date:, 20 Entered By: |
| |
| Annual Fees Waived for Not-for-Profit Organizations (documentary proof attached.) |
| FL ID #: |





CITY OF CORAL GABLES 2018 AUG 22 LOBBYIST ANNUAL REGISTRATION APPLICATION 41: 10 FOR EACH PRINCIPAL REPRESENTED

| | | REGISTRATIO | N #: | | |
|---|---------------------------------------|-----------------------|---|------------------------------|--|
| HAVE YOU BEEN RETA | INED TO LOBB | Y ANY OF THE F | OLLOWING FO | OR THE STA | TED PURPOSE? |
| CITY OFFICIALS: | Manager(s), Det their Assistant of | puty/Assistant City | Attorney(s), Hea ajor or Chief, Fire | ds or Directo Major or Ch | y Clerk, Assistant City rs of Departments, and nief, Building and Zon- cial or staff. |
| FOR THIS PURPOSE: | of any ordinanc | e, resolution, action | n or decision of t | he City Com | , defeat or modification mission; or any action, Committee or City Of- |
| IF THE FOREGOING AP | PLIES TO YOU, | YOU ARE REQU | IRED TO REGIS | STER AS A | LOBBYIST: |
| Print Your Name and Email | Address: Ali | icia Corral | | | al@miami.edu |
| Print Your Business Name, | f applicable: Ur | niversity of | Miami | | |
| Business Telephone Number | 305-2 | 284-6728 | | | |
| Business Address | 1535 Lo | evante Ave | c., Coral G | ables, F | FL 33146 ZIP CODE |
| Federal ID#: | | <u></u> | | | |
| State the extent of an Commission. | ny business or prof | essional relationship | you have with ar | ny current me | mber of the City |
| * | | | | | |
| | | | | | |
| principal represente NAME University | 72 | COMPANY NA | ME. IF APPLICA | RIE | |
| BUSINESS ADDRESS 15 | | | | | |



ANNUAL REPORT: On October 1st of each year, you are required to submit to the City Clerk a stelle optatement under oath listing all lobbying expenditures in excess of \$25.00 for the preceding calendar year. A statement is not required to be filed if there were no expenditures.

LOBBYIST ISSUE APLICATION: Prior to lobbying for a specific issue, you are required to fill out a Lobbyist Issue Application form with the Office of the City Clerk; stating under oath, your name, business address, the name of each principal who employed you to lobby, and the specific issue on which you wish to lobby.

NOTICE OF WITHDRAWAL: If you discontinue representing a particular client, a notice of withdrawal is required to be filed with the City Clark

| thed with the City Clerk. |
|--|
| ANNUAL LOBBYIST REGISTRATION FEE: This Registration must be on file in the Office of the City Clerk prior to The filing of an Issue Application to lobby on a specific issue, and payment of a \$250.00 Lobbyist Registration Fee is required. |
| I Aucia Corrol hereby swear or affirm under penalty of per- Print Name of Lobbyist jury that I have read the provisions of the City of Coral Gables Ordinance 2006- |
| 11, governing Lobbying and that all of the facts contained in this Registration |
| Application are true and that I agree to pay the \$250.00 Annual Lobbyist Regis- |
| tration Fee. Allicia Coval Signature of Lobbyist |
| STATE OF FLORIDA) |
| COUNTY OF MIAMI-) DADE |
| BEFORE ME personally appeared ALICIA CORRAL to me well known and known to me to be the person described in and who executed the foregoing instrument, and acknowledged to and before me that he/she executed said instrument for the purposes therein expressed. |
| WITNESS my Hand and Official Seal this Curgust 21, 2018. |
| Personally Known CAMILLE CILLI Camelle Celle |
| Produced ID Notary Public - State of Florida Notary Public Commission # FF 964718 State of Florida My Comm. Expires Jun 19, 2020 |
| \$250.00 Fee Paid Date: |
| Fee Waived for Not-for-Profit Organizations (documentary proof attached.) FL. ID#: |
| For Office Use Only |
| Data Entry Date:, 20 Entered By: |





2018 AUG 22 AM II: 10

CITY OF CORAL GABLES LOBBYIST ISSUE APPLICATION

| |] | REGISTRATION #: | | | |
|---|--|---|---------------------------------------|---|------------------------------------|
| HAVE YOU BEEN RETAINED TO LOBBY ANY OF THE FOLLOWING FOR THE STATED PURPOSE? | | | | | |
| i t | Manager heir Ass | City Commissioners, City Arr(s), Deputy/Assistant City Arrisistant or Deputy, Police Majorectors, Board/Committee Mem | ttorney(s), Head or or Chief, Fire | ds or Directors of e Major or Chief, l | Departments, and Building and Zon- |
| | OR THIS PURPOSE: To encourage the passage, defeat or modification of any ordinance, resolution, action decision of the City Commission; or any action, decision or recommendation of a Board, Committee or City Official. | | | | |
| IF THE FOREGOING APPI FILE THE FOLLOWING II ADDRESSED. ISSUE FEE REGISTRATION DOCUME | NFORM C: NO | MATION, UNDER OATH, CHARGE, PROVIDING Y | WITH THE C | CITY CLERK FO | OR EACH ISSUE |
| Print Your Name and Email Ad | ldress: | Alicia Corral | YIST | /acorral@m | niami.edu DDRESS |
| Print Your Business Name: | | University of Miami | | | <u></u> |
| Business Telephone Number: | | 305-284-8083 | | - | |
| Business Address: | (e | 1535 Levante Ave., | | les, FL 33146 ry, state | ZIP CODE |
| Corporation, Partnership, or Tru | ust Repr | esented: | | | |
| Principal Name: Universit | y of M | liami | | | |
| Principal Address: 1535 Lev | ante A | ve, Coral Gables, FL 331 | 46 Telep | shone Number: 30 | <u>15-284-808</u> 3 |
| ISSUE: Describe in detail, incluping plication is required for | | | ecific issue on v | vhich you will lobb | y: (Separate Ap- |
| 6500 Red Road | - Land | d Use applications, Histor | ic Preservati | on applications | |
| | | | | | # ±2 |
| - 2 | | | | | |

RECEIVED BY THE OFFICE OF THE CITY CLERK

| | I HUGA Corred hereby swear or affirm under penalty of per- | | | | |
|-----------------|--|----------------------|--|--|--|
| | jury that all the facts contained in this Application are true and that I am aware | | | | |
| | that these requirements are in compliance with the provisions of the City of Coral | | | | |
| | Gables Ordinance No. 2006-11 (06/06/2006); Ordinance No. 2017-44 | | | | |
| | (12/05/2017); governing Lobbying. | | | | |
| | Signature of Lobbyist Date 10 10 10 10 10 10 10 10 10 1 | | | | |
| | | | | | |
| STATE OF FL | ORIDA) | | | | |
| COUNTY OF DADE | MIAMI-) | | | | |
| described in an | personally appeared ALICIA CORRAL to me well known and known to me to be the d who executed the foregoing instrument, and acknowledged to and before me that he/she executed a purposes therein expressed. | e person said in- | | | |
| WITNESS my | Hand and Official Seal this acquist 21, 2018. | | | | |
| . , | ly Known Camelle Celle | | | | |
| Produce | CAMILLE CILLI Notary Public | | | | |
| | For Office Use Only | | | | |
| Data Entry Date | ::, 20 Entered By: | | | | |
| Annual Fees W | aived for Not-for-Profit Organizations (documentary proof attached.) | | | | |
| | | | | | |



CITY OF CORAL GABLES 2018 FEB 27 AM 9-35 LOBBYIST ANNUAL REGISTRATION APPLICATION

FOR EACH PRINCIPAL REPRESENTED

| | | REGISTRATION | N #: | |
|---|---|----------------------------------|---|--|
| HAVE YOU BEEN RETAIN | ED TO LO | BBY ANY OF THE FO | LLOWING FO | R THE STATED PURPOSE? |
| | Manager(s). their Assista | , Deputy/Assistant City A | Attorney(s), Head jor or Chief, Fire | Ianager, City Clerk, Assistant City Is or Directors of Departments, and Major or Chief, Building and Zon- ier City Official or staff. |
| | To encourage the approval, disapproval, adoption, repeal, passage, defeat or modification of any ordinance, resolution, action or decision of the City Commission; or any decision or recommendation of the City Commission, any Board, Committee or City Commission. | | | |
| IF THE FOREGOING APP | LIES TO Y | OU, YOU ARE REQUI | RED TO REGIS | STER AS A LOBBYIST: |
| Print Your Name and Email A | ddress: J | EFFREY S. BASS | | |
| | | LOBBYIST | ············ | EMAIL ADDRESS |
| Print Your Business Name, if | applicable: | SHUBIN & BASS PA | <u> </u> | |
| Business Telephone Number: | | 81-6060 | | |
| Business Address | 46 SW | 1ST STREET, #300 | , MIAMI, FL 3 | 3130-1610 |
| | ADDRESS | } | CITY, STATE | ZIP CODE |
| Federal ID#: 650383281 | | | | |
| State the extent of any Commission. | business or | professional relationship | you have with an | y current member of the City |
| NONE. | | | | |
| | | | | |
| DOINGIDAL DEDDECEMENT. | | | | |
| PRINCIPAL REPRESENTED: NAME UNIVERSITY OF | | | | LINIVERSITY OF MIAMI |
| | | | | UNIVERSITY OF MIAMI |
| BUSINESS ADDRESS 1320 Cora | South Dix Gables, F | tie Hwy, Suite 1250, FL 33146 | TELEPHONE I | NO.: (303) 284-2700 |

ANNUAL REPORT: On October 1st of each year, you are required to submit to the City Clerk a signed statement under oath listing all lobbying expenditures in excess of \$25.00 for the preceding calendar year. <u>A statement is not required to be filed if there were no expenditures.</u>

LOBBYIST ISSUE APLICATION: Prior to lobbying for a specific issue, you are required to fill out a Lobbyist Issue Application form with the Office of the City Clerk; stating under oath, your name, business address, the name of each principal who employed you to lobby, and the specific issue on which you wish to lobby.

NOTICE OF WITHDRAWAL: If you discontinue representing a particular client, a notice of withdrawal is required to be filed with the City Clerk.

ANNUAL LOBBYIST REGISTRATION FEE: This Registration must be on file in the Office of the City Clerk prior to The filing of an Issue Application to lobby on a specific issue, and payment of a \$250.00 Lobbyist Registration Fee is required.

| • | JEFFREY S. B. | ASS hereby swear or affir | m under penalty of per- | |
|---|---|---|--|---|
| | jury that I have read the pi | rovisions of the City of Coral | Gables Ordinance 2006- | |
| 11, governing Lobbying and that all of the facts contained in this Registration | | | | |
| Application are true and the | | nat I agree to pay the \$250.00 | Annual Leobyist Regis- | |
| | tration Fee. | Signature of Lol | obyist | |
| STATE OF FL | ORIDA) | | The state of the s | EMILY E VAUGHAN |
| COUNTY OF I | • | | (407) 398-0-6 | MY COMMISSION # FF99610 EXPIRES May 25, 2020 Florida Notary Service com |
| described in an | personally appeared JEFI and who executed the foregoin the purposes therein expressed | FREY S. BASS to make instrument, and acknowledge. | e well known and known t ed to and before me that he | o me to be the person |
| WITNESS my | Hand and Official Seal this | 9TH DAY OF FEBRUARY, | 2018 | |
| X Personal | | Notary F | De Cala | |
| Produce | d ID | State of | | 7 |
| \$250.00 Fee Pa | nid | Received By | Date: | |
| Fee Waived for | r Not-for-Profit Organization | s (documentary proof attached | i.) FL. ID#: | |
| | | For Office Use Only | | |
| Data Entry Date | e:, 20 | | Entered By: | |



CITY OF CORAL GABLES LOBBYIST ISSUE APPLICATION

2018 FEB 27 AM 9 36

| | REGISTRATION #:_ | | | |
|--|---|----------------------------------|----------------------|--|
| HAVE YOU BEEN RETAINED | TO LOBBY ANY OF THE | FOLLOWING FOR THE STA | ΓED PURPOSE? | |
| M: the | Mayor, City Commissioners, City Attorney, City Manager, City Clerk, Assistant City Manager(s), Deputy/Assistant City Attorney(s), Heads or Directors of Departments, and their Assistant or Deputy, Police Major or Chief, Fire Major or Chief, Building and Zoning Inspectors, Board/Committee Members, or any City Official or staff. | | | |
| de | To encourage the passage, defeat or modification of any ordinance, resolution, action or decision of the City Commission; or any action, decision or recommendation of any Board, Committee or City Official. | | | |
| IF THE FOREGOING APPLIFILE THE FOLLOWING IN ADDRESSED. ISSUE FEE: REGISTRATION DOCUMEN | FORMATION, UNDER OAT NO CHARGE, PROVIDING | H, WITH THE CITY CLERE | C FOR EACH ISSUE | |
| Print Your Name and Email Add | ess: JEFFREY S. B | ASS JBASS@ | SHUBINBASS.COM | |
| Print Your Business Name: | SHUBIN & BA | | L ADDRESS | |
| Business Telephone Number: | (305) 381-6060 |) | | |
| Business Address: | 46 SW 1ST ST ADDRESS | REET, #300, MIAMI, | FL 33130 ZIP CODE | |
| Corporation, Partnership, or Trus Principal Name: UNIVERS | Represented: | | | |
| Principal Address: 1320 South Coral Gabl | Dixie Hwy, Suite 1250, es, FL 33146 | Telephone Number: | (305) 284-2700 | |
| ISSUE: Describe in detail, include plication is required for | ing address, if applicable, of the each specific issue) | specific issue on which you will | lobby: (Separate Ap- | |
| General representati | on in matters related to car | mpus development. | | |
| Providing services as | s an attorney. | | | |
| 880 | | | | |

| JEFFREY S. BASS hereby swear or affirm under penalty of per- |
|---|
| Print Name of Lobbyist jury that all the facts contained in this Application are true and that I am aware |
| that these requirements are in compliance with the provisions of the City of Coral |
| Gables Ordinance No. 2006-11 (06/06/2006); Ordinance No. 2017-44 |
| (12/05/2017); governing Labbying. |
| |
| 02/09/2018 |
| Signature of Lobbyist Date |
| STATE OF FLORIDA) |
| COUNTY OF MIAMI-) DADE |
| BEFORE ME personally appeared JEFREY S. BASS to me well known and known to me to be the person described in and who executed the foregoing instrument, and acknowledged to and before me that he/she executed said instrument for the purposes therein expressed. |
| WITNESS my Hand and Official Seal this 9TH DAY OF FEBRUARY, 2018 |
| X Personally Known |
| Produced ID EMILY E VAUGHAN State of Florida |
| MY COMMISSION # FF996103 EXPIRES May 25, 2020 |
| (407) 393-0153 FloridaNotaryService.com |
| For Office Use Only |
| Data Entry Date: Entered By: |
| |
| |
| Annual Fees Waived for Not-for-Profit Organizations (documentary proof attached.) |
| FL ID #: |
| |









Neighboring Properties along Ponce de Leon facing north





