Appraisal Report

Prepared for

Mr. Leonard Roberts, CPA
Economic Development Department Assistant Director
The City of Coral Gables, Florida

Property Appraised

Vacant Land 35,000 square feet on the south side of Minorca Avenue, between Salzedo Street and Ponce de Leon Boulevard Coral Gables, FL 33134

Date of Valuation

April 30, 2016

Prepared by

Waronker & Rosen, Inc. 5730 SW 74th Street, Suite 200 South Miami, Florida 33143

JOSH L. ROSEN, MAI

File # 8446

Waronker & Rosen, Inc.

Real Estate Appraisers and Consultants

Miami-Dade County Office 5730 SW 74th Street, Suite 200 South Miami, Florida 33143

Broward / Palm Beach County Office 10191 W. Sample Road, Suite 211-A Coral Springs, Florida 33065

lee@waronkerandrosen.com

Lee H. Waronker, MAI, SRA Phone: (305) 665-8890 / Fax: (305) 665-5188 www.waronkerandrosen.com

Josh L. Rosen, MAI josh@waronkerandrosen.com

May 9, 2016

Mr. Leonard Roberts, CPA Economic Development Department Assistant Director The City of Coral Gables 2121 Ponce de Leon Boulevard, Suite 720 Coral Gables, FL 33134

Re: 35,000 square feet of Vacant Land South side of Minorca Avenue. between Salzedo Street and Ponce de Leon Boulevard Coral Gables, FL 33134

Dear Mr. Roberts:

WRI File No. 8446

We have prepared an appraisal report of the above referenced property for the purpose of estimating the market value of the fee simple interest subject to a hypothetical condition as of May 7, 2016. The terms market value, extraordinary assumption and fee simple interest are defined in the pages of this report. This report has been prepared based on the scope of work which is detailed on a following page. The reader of the appraisal is strongly advised to read the scope of work so as to understand the scope of this appraisal.

This report is intended for use only by the client and intended users as noted herein. No additional intended users are identified or intended. Use of this report by others is not intended by the appraiser. No one else, or any other entities, should rely on this appraisal other than those noted herein.

The subject property is located on the south side of Minorca Avenue, between Salzedo Street and Ponce de Leon Boulevard within the Central Business District (CBD) of the City of Coral Gables, Miami-Dade County, FL. It consists of a 35,000 square foot (0.80 acres) site. Currently the site is used for vehicle storage for a project being developed by the owner one-half block away. Zoning on this site is C, Commercial District with a CBD overlay by the city of Coral Gables, FL.

In order to prepare the analysis, we were supplied with a survey prepared by Ludovici and Orange Consulting Engineers, Inc. project no. 2012, dated March 7, 2012., No other information was provided and it is assumed that there are no plans or approvals in place. Any deviation from the information supplied and assumptions used herein will likely result in a change of value.

Mr. Leonard Roberts, CPA Economic Development Department Assistant Director The City of Coral Gables May 9, 2016

This appraisal is based on a hypothetical condition. A hypothetical condition is defined in The Dictionary of Real Estate Appraisal, 6th Edition (2015) as "a condition directly related to a specific assignment, which is contrary to what is known by the appraiser to exist on the effective date of the assignment results, but is used for the purpose of analysis. Hypothetical conditions are contrary to known facts about physical, legal, or economic characteristics of the subject property; or about conditions external to the property, such as market conditions or trends; or about the integrity of data used in analysis." The hypothetical condition in this report is as follows:

The hypothetical condition in this report is the west portion of the site (lots 5 to 11), that has a land use for mid-rise development, is being considered with a land use of hi-rise development, similar to the remainder of the site (lots 12 to 18), being the eastern portion. This is at the client's request. Lots 5 to 11 consist of 17,500 square feet with the land use designation of Commercial Mid-Rise Intensity (70 feet, 3.0 F.A.R.) and Lots 12 to 18 consisting of 17,500 square feet have the land use designation of Commercial Hi-Rise Intensity (150 feet, 3.0 F.A.R.). Of note is that Lots 5 to 11 are the only lots in Block 20 that have the Mid-Rise intensity versus Hi-Rise Intensity. Also of note is that the lots directly across from Lots 5 to 11 in Block 17, have that same Mid-Rise designation and not a Hi-Rise designation. The lots to the west of the subject lots are city owned municipal parking lots.

The above hypothetical condition, if found to be false or different in any way, would alter the opinions and/or conclusions of value, herein. The reader is strongly advised to be very familiar with this hypothetical condition and how it would affect value.

As a result of our investigation, it is our opinion that the market value of the fee simple interest *subject to a hypothetical condition* as of May 7, 2016, is in the amount of

NINE MILLION THREE HUNDRED THOUSAND DOLLARS (\$9,300,000)

Following the table of contents is the scope of work and the certification. The reader is advised to review the assumptions and conditions which follow the certification to understand the limitations applicable to this appraisal.

Very truly yours,

Josh L. Rosen, MAI

State-Certified General Real Estate Appraiser

License No. RZ395

Table of Contents

LETTER OF TRANSMITTAL	1
TABLE OF CONTENTS	3
SCOPE OF WORK	4
CERTIFICATION	5
GENERAL ASSUMPTIONS AND LIMITING CONDITIONS	7
INTRODUCTION	9
SUMMARY OF PERTINENT DATA	10
PLAT MAP	12
AERIAL PHOTOGRAPH	13
Survey	14
SUBJECT PHOTOGRAPHS	15
DESCRIPTION & ANALYSES	22
PURPOSE OF THE APPRAISAL	23
CLIENT, INTENDED USER AND USE OF THE APPRAISAL	23
DEFINITION OF REAL PROPERTY INTEREST APPRAISED	23
DEFINITION OF MARKET VALUE	24
LOCATION AND ADDRESS	25
LEGAL DESCRIPTION	25
OWNER OF RECORD	25
HISTORY OF THE SUBJECT PROPERTY	25
SITE DATA	26
ZONING	26
FLOOD ZONE	26
REAL ESTATE ASSESSMENT AND TAXES	27
DESCRIPTION OF THE SITE IMPROVEMENTS	28
NEIGHBORHOOD OVERVIEW	29
SUPPLY AND DEMAND	30
EXPOSURE TIME	33
TYPICAL PURCHASER OF THE SUBJECT	33
HIGHEST AND BEST USE	34
APPRAISAL PROCESS	35
COST APPROACH	36
INCOME CAPITALIZATION APPROACH	37
SALES COMPARISON APPROACH	38
RECONCILIATION OF VALUE	52
ADDENDA	53
COLINTY AREA DESCRIPTION	54

Scope of Work

The appraisal problem herein is to estimate the market value of the fee simple interest *subject to a hypothetical condition*.

This appraisal report contains a hypothetical condition. The reader is strongly advised to be familiar with the definition of a hypothetical condition because it is significant in understanding the premise of this appraisal. The definition is detailed on page 2 in the letter of transmittal. It is applicable to this appraisal because a change in the hypothetical condition would cause a change in the opinions and conclusions herein.

All appraisals begin by identifying the appraisal problem. Data on the subject property can be derived from various sources including but not limited to, the property owner, the county property appraiser's office, recorded plats and surveys. When possible, more than one source is utilized to confirm data and the data sources are acknowledged. Land size is based on surveys (when available), public records and recorded plats. Land measurements are not performed.

Valued herein is vacant land which can be valued by the following methods:

- 1. Sales Comparison Approach
- 2. Market Extraction
- 3. Allocation
- 4. Land Residual
- 5. Ground Rent Capitalization
- 6. Subdivision Analysis

The sales comparison approach was used herein and was considered the most applicable method in the valuation of the subject property. A search was performed for the sale of properties considered comparable to the subject property. Research of comparable sales and market data include, but is not limited to using the following data sources:

CoStar Imapp Newspaper clippings Board of Realtors' Multiple Listing Service Loopnet.com

Comparable sales are inspected and the transactional information is reported. Sale prices are from public records and are typically confirmed with a party to the transaction, i.e. buyer, seller, real estate agent, or closing attorney. All information is analyzed in processing the appraisal report and as support for the estimated value.

The scope of work for this assignment has been described above and is to be typical for an assignment of the nature of the subject appraisal problem.

Certification

The undersigned does hereby certify that, to the best of my knowledge and belief:

- 1. The statements of fact contained in this report are true and correct.
- 2. The reported analyses, opinions, and conclusions are limited only by the reported assumptions and limiting conditions and are my personal, impartial, and unbiased professional analyses, opinions, and conclusions.
- 3. I have no present or prospective interest in the property that is the subject of this report and no personal interest with respect to the parties involved.
- 4. I have no bias with respect to the property that is the subject of this report or to the parties involved with this assignment.
- 5. My engagement in this assignment was not contingent upon developing or reporting predetermined results.
- 6. My compensation for completing this assignment is not contingent upon the development or reporting of a predetermined value or direction in value that favors the cause of the client, the amount of the value opinion, the attainment of a stipulated result, or the occurrence of a subsequent event directly related to the intended use of this appraisal.
- 7. My analyses, opinions and conclusions were developed, and this report has been prepared, in conformity with the following requirements.
 - Uniform Standards of Professional Appraisal Practice (USPAP)
 - The Code of Professional Ethics and Standards of Professional Practice of the Appraisal Institute
 - The State of Florida requirements for state-certified appraisers
- 8. I have complied with the USPAP Competency Rule.
- 9. This appraisal report sets forth all of the limiting conditions imposed by the terms of this assignment or by the undersigned affecting the analyses, opinions and conclusions contained in this report.
- 10. No one provided significant real property appraisal assistance to the person signing this certification.
- 11. The use of this report is subject to the requirements of the Appraisal Institute relating to review by its duly authorized representatives. Additionally, it is subject to review by the state of Florida relating to review by the real estate appraisal subcommittee of the Florida Real Estate Commission.

- 12. As of the date of this report Josh L. Rosen, MAI has completed the continuing education program of the Appraisal Institute.
- 13. I, Josh L. Rosen, MAI have made a personal inspection of the property that is the subject of this report.
- 14. Neither the undersigned, nor Waronker & Rosen, Inc. have performed any valuation or professional services involving the subject property in any capacity, nor have we been involved with the management, leasing, disposition, nor any similar service regarding the subject property in the past three years.

Josh L. Rosen, MAI

State-Certified General Real Estate Appraiser

License No. RZ395

Date of Report May 9, 2016

General Assumptions and Limiting Conditions

This appraisal report has been made with the following general assumptions:

- No responsibility is assumed for the legal description or for matters pertaining to legal or title considerations. Title to the property is assumed to be good and marketable unless otherwise stated.
- 2. The property is appraised free and clear of any or all liens or encumbrances unless otherwise stated.
- 3. Responsible ownership and competent property management are assumed.
- 4. The information furnished by others is believed to be reliable but, no warranty is given for its accuracy.
- 5. All engineering studies are assumed to be correct. Any plot plans or illustrative material in this report are included only to help the reader visualize the property.
- 6. It is assumed that there are no hidden or unapparent conditions of the property, subsoil, or structures that render it more or less valuable. No responsibility is assumed for such conditions or for obtaining the engineering that may be required to discover them. The values estimated herein are subject to typical inspections such as roof, structural, and termite, if applicable.
- 7. It is assumed that the property is in full compliance with all applicable federal, state and local environmental regulations and laws unless the lack of compliance is stated, described and considered in the appraisal.
- 8. It is assumed that the property conforms to all applicable zoning and use regulations and restrictions unless a non-conformity has been identified, described and considered in the appraisal.
- 9. It is assumed that all required licenses, certificates of occupancy, consents, and other legislative or administrative authority from any local, state or national government or private entity or organization have been or can be obtained or renewed for any use on which the opinion of value contained in this report is based.
- 10. It is assumed that the use of the land and improvements is confined within the boundaries or property lines of the property described and considered in the appraisal.
- 11. Unless otherwise stated in this report, the existence of hazardous materials, which may or may not be present on the property, was not observed by the appraiser. The appraiser has no knowledge of the existence of such materials on or in the property. The appraiser, however, is not qualified to detect such substances. The presences of substances such as asbestos, ureaformaldehyde foam insulation or other potentially hazardous materials may affect the value of the property. The value estimated is predicated on the assumption that there is no such material on or in the property that would cause a loss in value. No responsibility is assumed for any such conditions, or for any expertise or engineering knowledge required to discover them. The intended user is urged to retain an expert in this field, if desired.

- 12. The physical condition of the improvements, if any, described herein was based on visual inspection. No liability is assumed for the soundness of structural members, since no engineering tests were made of same.
- 13. Neither all nor any part of this appraisal report shall be disseminated to the general public using the appraiser's name or appraisal designation, without prior written consent of the appraisers signing this appraisal report.
- 14. Authorization is not allowed for the out-of-context quoting from, or partial reprinting of, this appraisal report.
- 15. By reason of the report, there is no requirement to testify with reference to the property herein appraised, unless arrangements have been previously made.
- 16. The reader should be advised that our employment was not contingent on the appraisal providing a minimum valuation, a specific calculation or the approval of a loan. Additionally, we have complied with the USPAP Competency Rule.

Limiting Conditions:

- 1. The allocation of total value between land and improvements applies only under the described utilization. The separate valuations for land and improvements must not be used in conjunction with any other appraisal and are invalid if so used.
- 2. The Americans with Disability Act (ADA) became effective January 26, 1992. The appraiser has not made a specific compliance survey and analysis of this property to determine whether or not it is in conformity with the various detailed requirements of the requirements of the ADA. It is possible that a compliance survey of the property and a detailed analyses of the requirements of the ADA, could reveal that the property is not in compliance with one or more of the act. If so, this fact could have a negative impact upon the value of the property. Since the appraiser has no direct evidence relating to this issue, possible noncompliance with the requirements of ADA was not considered in estimating the value of the property.

Introduction



Summary of Pertinent Data

Location: South side of Minorca Avenue, between Salzedo

Street and Ponce de Leon Boulevard in the Central Business District of the City of Coral Gables,

Miami-Dade County, FL

Address: None assigned yet.

Type of Use: Vacant land

Zoning: C, Commercial District with a CBD overlay by the

city of Coral Gables, FL

Census Tract: 62.06

Flood Zone: X (Map 12086C0294L)

Land Area: 35,000 square feet (0.80 acres)

Value by Cost Approach: Not applicable

Value by Income Capitalization Approach: Not applicable

Value by Sales Comparison Approach: \$9,300,000

Market Value Estimate of the Fee

Simple Interest subject to

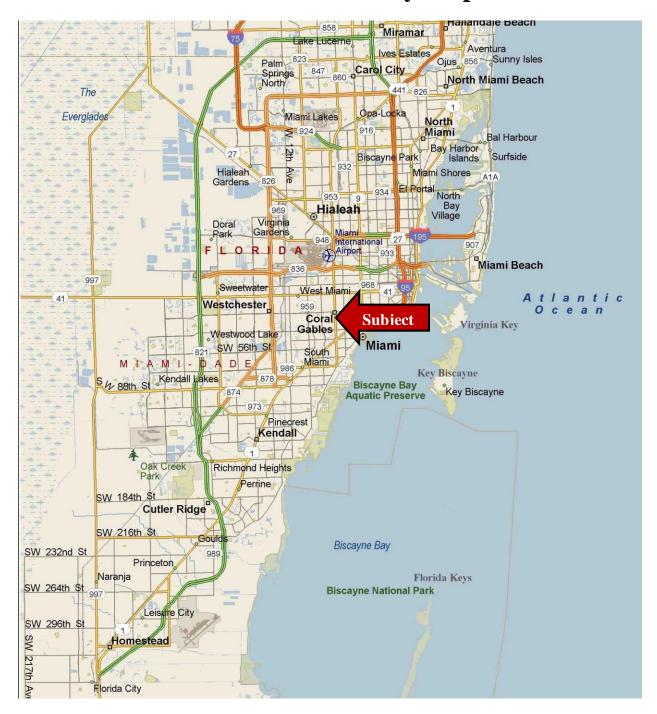
a Hypothetical Condition: \$9,300,000

Date of Valuation: May 7, 2016

Date of Report: May 9, 2016

This appraisal report contains a hypothetical condition. The reader is strongly advised to be familiar with the definition of a hypothetical condition because it is significant in understanding the premise of this appraisal. The definition is detailed on page 2 in the letter of transmittal. It is applicable to this appraisal because a change in the hypothetical condition would cause a change in the opinions and conclusions herein.

Miami-Dade County Map




Plat Map



Aerial Photograph




Survey



Subject Photographs



View looking southwest from Minorca Avenue.



View looking southeast from Minorca Avenue



View inside the subject looking southwest from its northeast corner



View inside the subject looking southeast from the northwest corner




Looking northeast at subject property south property line from the adjacent municipal parking lot



Looking southwest at the east property line




Looking northwest at the east property line from the adjacent alley




Looking at west property line from adjacent municipal parking lot



View inside subject looking northwest from its southeast corner




View northeast along the subject east end towards Minorca Avenue



View looking east along Minorca Avenue. Subject property at left.



View looking west along Minorca Avenue. Subject property at right.



View looking east along rear alley. Subject property at left.



View looking west along rear alley. Subject property at right.

Appraiser Qualifications

JOSH L. ROSEN, MAI

Education: The University of Florida, Gainesville, Florida. School of Business

Administration.

Major in Real Estate and Urban Analysis. Awarded degree of Bachelor of

Business Administration, May 1983.

Affiliations: MAI Designation (No. 11800) awarded by the Appraisal Institute in 2001.

State-Certified General Real Estate Appraiser, State of Florida, License

Number RZ395, May 1990.

Experience: Appraised various types of properties, including:

Office Buildings Hotels and Motels Office Condominiums

Warehouses Amusement Park Service Stations

Shopping Centers Golf Courses Marinas

Apartment Bldgs. Industrial Buildings Special Purpose Facilities Restaurants Vacant Land Churches and Synagogues

Residences Residential Condominiums Dockominiums

Vice President/Principal, Waronker & Rosen, Inc., Miami, Florida, from 1987

to present

Appraiser, *Property Consultants*, *Inc.*, Miami, Florida, from 1983 to 1987.

Course Work: Appraisal Institute:

Course 1A-1 Real Estate Appraisal Principles

Course 1A-2 Basic Valuation Procedures

Course 1B-A Capitalization Theory and Techniques, Part A
Course 1B-B Capitalization Theory and Techniques, Part B

Course 2-1 Case Studies in Real Estate Valuation
Course 2-2 Report Writing and Valuation Analysis

Courses 410, 420 & 430 Standards of Professional Practice, Parts A, B & C

Litigation Valuation

Appraising Non-Conforming Uses

Partial Interest Valuation - Undivided

Appraising Distressed Commercial Real Estate

Hotel Appraising – New Techniques for Today's Uncertain Times

Fundamentals of Separating Real and Personal Property

from Intangible Business Assets

Evaluating Commercial Construction

Redefining the Appraisal and it's Role in an Evolving Banking Environment

Other: Past Regional Representative for Region X of the Appraisal Institute

Past Director of the South Florida Chapter of the Appraisal Institute

Partial Client List

LENDERS

1st United Bank Amerasia Bank Apollo Bank

BAC Bank

BNY Mellon Bank

BankUnited

Bank of America

Bank of Coral Gables

Bank Leumi

Bessemer Trust

Branch Banking and Trust (BB&T)

BridgeInvest, LLC

C1 Bank

CNL Bank

Capital Bank

Cigna Investments, Inc.

Citibank and Citicorp

City National Bank of Florida

Coconut Grove Bank

Comerica Bank

Credit Suisse First Boston Mortgage

Capital, LLC

Espirito Santo Bank of Florida

Executive National Bank

Fifth Third Bank

First Bank of Miami

First National Bank of South Miami

FirstBank Florida

Florida Community Bank

Gibraltar Private Bank and Trust

HSBC Bank, N.A.

Holliday Fenoglio Fowler, LP

Intercredit Bank, N.A.

International Finance Bank

Israel Discount Bank of New York

JP Morgan Chase Bank

Live Oak Bank

Lloyds Int'l. Bank (Lloyds of

London)

Lutheran Brotherhood

Marquis Bank

Morgan Stanley Mortgage Capital

Northern Trust Bank

Ocean Bank

OptimumBank

Popular Community Bank

Professional Bank

Regions Bank

Sabadell United Bank

Space Coast Credit Union

Stonegate Bank

SunTrust Bank

Terrabank, N.A.

TD Bank, N.A. Totalbank U.S. Century Bank Wells Fargo Bank

Zions First National Bank

LIFE INSURANCE COMPANIES

Allstate Insurance Company American General Life Insurance Co.

Equitrust Life Insurance Co.

Fortis Capital Corp. & Life Insurance Company

Franklin Life Insurance Company General American Life Insurance Co. Independent Order of Foresters John Alden Life Insurance Company Kansas City Life Insurance Company Lumberman's Life Insurance Company Omaha Woodmen Life Ins. Society Standard Life Insurance Company

CORPORATIONS

Church of Jesus Christ of the **Latter-Day Saints**

State Farm Insurance Company

Sun Life Insurance Co. of America

Florida Power and Light Corp. (FPL)

JC Penny Corporation

The Wendy's Company

Chevron U.S.A., Inc.

Johnson and Johnson Company

DEVELOPERS AND INVESTORS

Berkowitz Development Group

Bristol Group, Inc.

Fifteen Group, Inc.

Franklin Street Properties

Flagler Development Corporation

Goldman Properties

Hampshire Real Estate Companies

Lennar Corporation

MDM Development, Inc.

Napolitano Realty and Harnap Corp.

Noble House Resorts and Hotels

Ocean Properties, Ltd.

Panther Real Estate

PLC Investments, LLC

R.K. Associates, Inc.

The Scott Robins Companies

Wometco Enterprises, Inc.

GOVERNMENT AGENCIES

Broward County School Board

Broward County Public Works Dept.

City of Coral Gables

City of Miami Beach

City of Miami General Services Administration

Federal Deposit Insurance Corp.

Federal Home Loan Mortgage Corp.

(FHLMC)

Florida Dept. of Environmental Protection

Florida Department of Transportation

Florida Keys Aqueduct Authority

Miami-Dade Water and Sewer Authority

Miami-Dade Co. -Aviation Authority

Miami-Dade Co. - County Attorney's Office

Miami-Dade Co. - General Serv. Admin.

Miami-Dade Co. - Housing & Urban Dev

Miami-Dade Co. - Public Works Dept.

Miami-Dade Co. - School Board

Miami Parking Authority

Nature Conservancy, Florida Chapter

South Florida Water Management Distric United States Department of Justice

United States General Serv. Admin.

United States Postal Services

Village of Pinecrest

LAW FIRMS

Akerman, Senterfitt & Eidson

Arnstein & Lehr, LLP

Barranco & Associates, P.A.

Berger Singerman

Berman, Wolfe Rennart Vogel &

Mandler, P.A.

Carlton Fields

Colson Hicks Eidson, P.A.

Greenberg Traurig, P.A.

Holland & Knight

Kirkpatrick and Lockhart

Kutner and Associates

Richman Greer

Shutts & Bowen, LLP

Stearns, Weaver, Miller, Weissler,

Alhadeff & Sitterson, P.A.

Steel Hector and Davis

Tabas, Freedman, Soloff, Brown &

Rigali, P.A

Tripp Scott

Weiss Serota Helfman Pastoriza Cole & Boniske, P.A.

Notable Properties Appraised

Miami-Dade County

Miami Seaquarium	Virginia Key	Miami Free Zone – Global Trade Cntr	Miami
Miami International Airport	Miami	Metropolitan Hospital of Miami	Miami
City of Miami Correctional Facility	Miami	Spinnaker Marina	North Miami
Country Club of Miami Golf Course	Miami	Virginia Key & Rickenbacker Marinas	Key Biscayne
Mel Reese Golf Course	Miami	Waterways Yacht Basin	Miami
Burger King Headquarters - Waterford	Miami	Porto Vita Club and Spa	Aventura
Doctors Hospital	Coral Gables	Ocean Steps Entertainment Center	S. Miami Beach
Beacon Centre Development	Miami	Indian Creek Country Club	Indian Creek
FBI Headquarters	Miami	BIV Tower	Miami
Gables Waterway Executive Center	Coral Gables	Courthouse Tower	Miami
Joe's Stone Crab restaurant	Miami Beach	South Shore Hospital	Miami Beach
Doral Ocean Beach Resort (formerly)	Miami Beach	SouthCom Headquarters	Miami
Metro-Dade Bus Facility	Miami		

Fort Lauderdale/Broward County

Florida Medical Center (Hospital)	Ft. Lauderdale	
Jackson Marine Center	Ft. Lauderdale	
Las Olas Centre Office Building	Ft. Lauderdale	
Martha's Restaurant	Hollywood	
Various Luxury Single Family Homes	Fort Lauderdale	
Seneca Industrial Park	Pembroke Park	

Monroe County/Florida Keys

Marriott Key Largo Bay Beach Resort	Key Largo
Islander Resort	Islamorada
Hawk's Cay Resort, Marina and DRI	Duck Key
Westin, formerly Hilton Resort and Sunset Key Island	Key West
Little Palm Island	Little Torch Key
Louis' Backyard Restaurant	Key West
Ocean Key Resort	Key West
Sloppy Joe's Bar	Key West
Truman Annex - Navy Base	Key West

Other Florida Counties

Jupiter Beach Resort	Jupiter, Palm Beach County	
La Playa Beach Resort	Naples, Collier County	
Sheraton Four Points	Orlando, Orange County	
Spring Hill Suites	Tampa, Hillsborough County	
Hilton Carillon Park	St. Petersburg, Pinellas County	

Outside of the United States

Various Single Family Homes	Cat Cay, Bahamas	
Single Family Home	Casa de Campo, Dominican Republic	
Sapphire Beach Resort	St. Thomas, U.S. Virgin Islands	
Hotel Site	Grand Turks and Caicos Islands	
Montego Beach Resort	Montego Bay, Jamaica	
Botany Bay Subdivision (400 acres)	St. Thomas, U.S. Virgin Islands	
Ocean Club Resort	Grand Turks and Caicos Islands	
Land lease under Ritz Carlton	San Juan, Puerto Rico	
Various Land Holdings	St. Croix, U.S. Virgin Islands	
Vacant Land	West End, Grand Bahama Island	
Buccaneer Hotel and Golf Course	St. Croix, U.S. Virgin Islands	

Description & Analyses



Purpose of the Appraisal

The purpose of this appraisal is to estimate the market value of the fee simple interest *subject to a hypothetical condition* as of May 7, 2016. The term fee simple interest is defined below and the term market value is defined on the following page.

Client, Intended User and Use of the Appraisal

The intended user of this appraisal is City of Coral Gables (client). The intended use is for a possible acquisition. No purchaser or seller of the subject property, nor any borrower are intended users of this appraisal and no such parties should use or rely on this appraisal for any purpose. All such parties are advised to consult with appraisers or other professionals of their own choosing. No additional intended users are identified or intended.

Definition of Real Property Interest Appraised

The real property interest appraised herein is that of the fee simple interest, defined as follows:

Fee Simple Interest: an absolute fee without limitations to any particular class of heirs, but subject to the limitations of eminent domain, escheat, police power and taxation. An inheritable estate.

Definition of Market Value

Market Value is the major focus of most real property appraisal assignments. Both economic and legal definitions of market value have been developed and refined.¹ The Uniform Standards of Professional Appraisal Practice (USPAP) states Market Value is "a type of value, stated as an opinion, that presumes the transfer of property (i.e., a right of ownership or a bundle of such rights), as of a certain date, under specific conditions set forth in the definition of the term identified by the appraiser as applicable in the appraisal".² This requires the appraiser to identify the definition of market value and its authority.

The definition that follows is the basis of the valuation in this appraisal and the source is the Interagency Appraisal and Evaluation Guidelines; December 10, 2010, Federal Register, Volume 75 Number 237, Page 77472.

Market Value is defined as "the most probable price which a property should bring in a competitive and open market under all conditions requisite to a fair sale, the buyer and seller each acting prudently and knowledgeably, and assuming the price is not affected by undue stimulus. Implicit in this definition are the consummation of a sale as of a specified date and the passing of title from seller to buyer under conditions whereby:

- Buyer and seller are typically motivated;
- Both parties are well informed or well advised, and acting in what they consider their own best interests;
- A reasonable time is allowed for exposure in the open market;
- Payment is made in terms of cash in U.S. dollars or in terms of financial arrangements comparable thereto; and
- The price represents the normal consideration for the property sold unaffected by special or creative financing or sales concessions granted by anyone associated with the sale."³

This market value definition is referenced within the appraisal regulations of the following governmental agencies:

- Title XI of the Financial Institutions Reform, Recovery, and Enforcement Act (FIRREA) of 1989
- Department of the Treasury
- The Federal Reserve System (FRS)
- Federal Deposit Insurance Corporation (FDIC)
- Office of Comptroller of the Currency (OCC)

_

¹ Appraisal of Real Estate, 14th Edition, page 58

² USPAP 2014-2015, page U-3

³ Interagency Appraisal and Evaluation Guidelines; December 10, 2010, Federal Register, Volume 75 Number 237, Page 77472

Location and Address

The subject property is located on the South side of Minorca Avenue, between Salzedo Street and Ponce de Leon Boulevard in the Central Business District of the City of Coral Gables, Miami-Dade County, FL.

Address: None assigned yet

Legal Description

Lots 5 through 18, Block 20, of CORAL GABLES SECTION 'K', according to the Plat thereof, as recorded in Plat Book 8, at Page 33, of the Public Records of Miami-Dade County, Florida.

Source: www.miamidade.gov and survey

Owner of Record

C/LEJEUNE, LLC 135 San Lorenzo Ave, #750 Coral Gables, FL 33146

Source: www.miamidade.gov

History of the Subject Property

This property was last sold in April, 2012 for \$4,500,000. This sale was recorded in the Public Records of Miami-Dade County at Official Records Book 28081, Page 4484. The sale was a result of a pending foreclosure whereby the current owner took title from the owner in default subject to the mortgage.

According to various real estate services, the subject property is not under contract or listed for sale.

Source: www.miamidade.gov

Site Data

The subject site is rectangular. There is frontage of approximately 350 feet of frontage along the south side of Minorca Avenue, a two lane asphalt paved road in above average condition. There is also frontage of 350 feet along the north side of an alley that ruins east-west from Salzedo Street to a point where it intersects with an access drive and some parking for a neighboring building whereby it exits to Alcazar Avenue. Depth is approximately 100 feet. Per the public records the total area of the parcel is 35,000 square feet (0.80 acres). The subject property is accessible from Minorca Avenue and the rear alley. The site is level and at approximate street grade. Utilities available to the site are:

Electric: Florida Power and Light

Telephone: AT&T

Water and Sewer: Miami-Dade Water and Sewer

Zoning

The subject property is zoned C, Commercial District with a CBD overlay per the land use map by the city of Coral Gables, FL. This zoning allows a wide variety of commercial community and municipal uses, including (but not limited to) offices, restaurants, retail, medical, parking and vehicle sales and service. Residential uses are not allowed except where mixed-use overlay zoning also applies. Maximum Floor Area Ratio is 3.0, or up to 3.5 with bonuses for Mediterranean architecture. Maximum building height is determined by the underlying land use designation, but building heights above 45 feet require a minimum lot size of 20,000 sq. ft. and a minimum of 200 feet of primary street frontage. Parking requirements are dependent on the use.

Lots 5 to 11 being the west portion of the site and consisting of 17,500 square feet have a land use designation of Commercial Mid-Rise Intensity (70 feet, 3.0 F.A.R.) and Lots 12 to 18 and consisting of 17,500 square feet have a land use designation of Commercial Hi-Rise Intensity (150 feet, 3.0 F.A.R.). Of note is that Lots 5 to 11 are the only lots in Block 20 that have the Mid-Rise intensity versus Hi-Rise Intensity. Also of note is that the lots directly across from Lots 5 to 11 in Block 17, have that same Mid-Rise designation and not Hi-Rise. The lots to the west of the subject lots are city owned municipal parking lots.

Flood Zone

The subject is within Flood Zone X, areas of minimal flood hazard from the principal source of flood in the area and determined to be outside the 0.2 percent annual chance floodplain. This flood zone has non-mandatory, but available, purchase of flood insurance in participating communities. This identification was located on Flood Insurance Rate Map, Community Panel No. 12086C0294L, revised September 11, 2009. For insurance purposes, a surveyor should be contacted to verify the exact zone by a flood elevation certificate, as well as its impact on insurance.

Source: www.miamidade.gov and www.imapp.com

Real Estate Assessment and Taxes

Taxing Authority: Miami-Dade County

Assessment Year: 2015
School Board Millage Rate: 07.6120
City, County, Region Millage Rate: 11.8470
Total Millage Rate: 19.4590

Parcel ID Number: 03-4108-006-1730

The Miami-Dade Property Appraiser reports two values; Assessed Value and Market (Just) Value, also referred to as Just Value. Millage rates are multiplied times the respective values to calculate real estate taxes.

Nonresidential properties are subject to the Non Homestead Cap which limits increases in the assessed value to 10% annually. Single family residences are subject to the Save Our Homes Amendment which limits the increase for a home to 3% annually, or the Consumer Price Index (CPI), whichever is less. A change in ownership resets the base year of the cap to the following year. When this occurs the assessed value will be equal to the market (just) value. There is no cap on the increase in market value. Following is a summary of the reported market (just) and assessed values.

TYPE OF VALUE	VALUE	SQ.FT. SIZE ¹	VALUE PER SQ.FT.
Land Value	\$4,389,000	35,000	\$125.40
Building Value	\$0	0	\$0.00
Extra Features Value	\$0		
Market (Just) Value	\$4,389,000	0	\$125.40
Assessed Value	\$4,389,000	0	\$125.40

To calculate real estate taxes, the school board millage rate is multiplied times the market (just) value. In addition, the county, city and regional millage rate is multiplied times the assessed value. The results of each are added together to indicate the total real estate taxes.

¹ This is the size per the Miami-Dade County Property Appraiser's records.

The real estate taxes are estimated as follows:

TAXING AUTHORITY	MILLAGE (A)	VALUE (B)	TAXES (A x B)
School Board	.0076120	\$4,389,000	\$33,409
City, County & Regional	.0118470	\$4,389,000	\$51,996
Estimated Real Estate Taxes			\$85,406
Taxes Per Square Foot			\$2.44

There is a 4% discount given for early (November) payment of taxes which would reduce the estimated real estate taxes to \$81,990, (\$85,406 minus 4%).

Florida Statutes require assessments to be at 100% of market (just) value with an allowable adjustment to indicate net proceeds that would be derived from a sale. This adjustment varies dependent on the taxing authority with the Miami-Dade County Property Appraiser's office typically designating in the range of 15%. Based upon the value estimated in this appraisal the assessment is below what is appropriate.

An assessment at 15% below the market value of \$9,300,000 estimated in this appraisal would be \$7,905,000, resulting in taxes of \$153,823.

As per the public records there does not appear to be any back taxes due for the subject property.

The Value Adjustment Board (VAB) website for tax appeals indicates "no folio found" for a 2013 or 2015 tax appeal, and the 2014 taxes were appealed but prior to any appeal being scheduled a petition was withdrawn.

Description of the Site Improvements

Parking: The area is not striped for parking, but there is significant area

available for parking

Paving: Compacted white sand only

Fencing: Chain link fencing with two rolling access gates

Landscaping: None

Neighborhood Overview

General Neighborhood Data

Location: Urban

Built Up: 90% to 100%
Growth Rate: Steady
Property Values: Increasing
Demand/Supply: In balance

Present Land Use: Mixed use including office, retail and residential

Change in Present Land Use: Likely

Predominant Use: Mixed use including retail, office and residential

Property Compatibility: Average
General Appearance of Properties: Good
Appeal to Market: Very good

Adjacent Uses

East: Office building

West: Municipal parking lot

South: Municipal parking lot and commercial low-rise

buildings

North: Commercial low-rise buildings and high-rise office

condominium building and its parking garage

LinkagesDistanceAccessPublic Transportation:Within a few blocksExcellentEmployment Centers:Within a few blocksExcellentExpressway Access:Two to three milesGoodMiami International Airport:Three to five milesGood

Supply and Demand

The subject property consists of 35,000 square feet of land located within the Central Business District of the City of Coral Gables. The subject property is located on the south side of Minorca Avenue, between Ponce de Leon Boulevard and Salzedo Street, two blocks north of Alhambra Plaza.

The subject benefits from being between LeJeune Road and Ponce de Leon Boulevard, both very important north-south arterial roads providing the primary means of access through Coral Gables and to the airport. To the west and south are upscale residential neighborhoods with average household incomes at the top of the Miami-Dade County range. These desirable characteristics allow the area to maintain higher rental rates, occupancy levels and sales prices. The surrounding area experienced much less rent, occupancy and price erosion during the recent recession than most neighboring communities, and continue to make it one of the more attractive areas for development. Large-scale development continues to move ahead. Among the most prominent recently completed, under construction and planned developments both in the subject area as well as the south and southwest areas are:

- Gables Ponce Phase I, a recently completed 10-story mixed use project with approximately 370 rental apartments and 84,000 square feet of ground floor retail located south of the Central Business District on Ponce de Leon Boulevard and LeJeune Road, just north of South Dixie Highway in the southern Merrick Park area.
- Gables Ponce Phase II, a re4cently completed 10-story building with 119 rental apartments above a three-story office complex comprising 24,000 square feet of office space, located along Ponce de Leon Boulevard just east of LeJeune Road (and across a public alley from the Phase I building described above).
- Gables Ponce III, a planned mixed-use development between Ponce de Leon Boulevard and LeJeune Road, just north of South Dixie Highway in the Merrick Park area. This will have 204 multi-family units and 12,500 square feet of commercial space.
- Another major development being planned to the south in the southern portion of the Central Business District, but on hold is the Mediterranean Village, an assemblage of approximately 7 acres. This development will be on the east side of Ponce Circle and Ponce de Leon Boulevard at 2801 to 3001 Ponce de Leon Boulevard, along with multiple properties to the east. The developer Agave, LLC has a very prominent presence in Coral Gables with several signature developments. The Mediterranean Village development will be a mixed-use development, at an anticipated cost of over \$500 million. It will have to be of a very high quality, similar to Shoppes at Merrick Park in Coral Gables and Mizner Park in Boca Raton. The development will include Class A office space of approximately 314,000 sq. ft.; a high-end hotel which will include 184 rooms; an estimated 324,400 sq. ft. to include retail and restaurant space and 229 residential units. This project is expected to completely change the southern portion of the CBD in Coral Gables bridging the Miracle Mile district with the Shoppes of Merrick Park area.

- Gables Station, a planned 330,000 square foot "vertical retail center" by Berkowitz Development Group, with 69,000 square feet at street level and a 1,450 car parking garage located on South Dixie Highway in the Merrick Park area. The project is on hold at present with the developer having it under contract to another entity who will develop a mixed-use project which is in the planning stages seeking approvals.
- Ponce & Bird, a 276-unit multi-family project on Bird Road and Ponce de Leon Boulevard in the Merrick Park area.
- Merrick Manor, a planned mixed-use project with 227 rental apartments and 19,000 square feet of ground floor retail space, located south of the subject between LeJeune Road and Laguna Street in the Merrick Park area.
- A planned 14-story 246-unit residential development on a full city block at Bird Road, between 37th Court and 38th Avenue in the City of Miami east of the Merrick Park area.
- A purchase by Baptist Health Systems of a site on LeJeune Road at the west entrance to the Village of Merrick Park where they are to construct 47,740 square feet of medical office space and a parking garage.
- A planned development on the south side of Bird Road, between Ponce de Leon Boulevard and LeJeune Road, one block north of the Village of Merrick Park and a block west of the 4000 Ponce, housing office, retail and the Collection Automotive Group. One of the buyers owns 4000 Ponce and the Collection and has purchased the interest of the other buyer. Reportedly to be constructed is 126 multi-family units and 42,000 square feet of commercial space, however this is on hold due to litigation between former partners.
- A planned development at the southwest corner of Antilla Avenue (approximately SW 12th Street) and Ponce de Leon Boulevard. The developer has just broken ground and intends to build a 16 story condominium office building containing 96,427 square feet, 47 units and 322 parking spaces.
- At the intersection of Salzedo Street and Minorca Avenue (2020 Salzedo), a mixed use project is under construction. It will consist of 214 multi-family residential units and 48,000 square feet of commercial space.
- A proposed development of an 18-story, 282 apartment development and an expansion to the existing Publix Grocery store at 2551 LeJeune Road along with a 793 space parking garage.
- At 2524 LeJeune Road is an under construction Starwood brand Aloft and Sojourn Boutique Hotel with restaurant scheduled for completion in 2016. This will include
- At 100 Alhambra Circle, just breaking ground is Columbus Center III, a 200-unit multifamily development with 5,500 square feet of commercial space.
- 2222 Ponce de Leon Boulevard is a mixed-use center that consists of a refurbished office building with a proposed large expansion for a total of 90,000 square feet of office and 33 multi-family residential units.

- A recently completed development known as "The Palace at Coral Gables", which is at the north and south sides of Andalusia Avenue, just west of Douglas Road. It is an eight-story building with 245 luxurious senior living residences, commercial space and parking on the ground floor and a parking garage on the seven levels above.
- In the south portion of Coral Gables is a recently approved mixed-use development on the Holiday Inn site on South Dixie highway near the City of South Miami Business District. Paseo de la Riviera will consist of 236 multi-family residential units, a 252-unit hotel and 18,400 square feet of commercial space.
- There are two one plus acre sites on the north side of Andalusia Avenue, between LeJeune Road and Ponce de Leon Boulevard. They are city owned sites with parking garages. The city is currently preparing second phase requests for proposals about either joint development of parking or mixed use development and/or selling one of the parcels.

Another very significant presence in the CBD is Bill Ussery Motors, a Mercedes Benz dealership. The dealership has been in business and family owned since 1953 and is consistently one of the top dealers in the country. They have significant real estate holdings to the east and northeast of the subject and are at present accumulating numerous parcels for a large expansion on multiple properties to include more showroom and service space as well as vehicle storage.

The noted properties do not include multiple smaller projects throughout Coral Gables. Reportedly there are approximately 40 projects of all types under construction or in the planning stages comprising 2,700 units. 1.5 million square feet of office space and 740 hotel rooms.

Conclusion

The projects noted point to a significant amount of development underway within the Coral Gables market. These projects are the result of market conditions that have become very favorable for development of mixed-use to include multi-family, office and retail. These factors coincide with a general improvement in overall economic conditions and increasing consumer confidence as the economy continues its steady recovery from the recession. Market evidence points to very favorable conditions for development of one or a combination of all being retail, office and multi-family product at the subject location. Demand is currently high enough to support development, however careful consideration should be given to such a large supply of all types of product being planned and under construction.

Exposure Time

Exposure time is the "estimated length of time that the property interest being appraised would have been offered on the market prior to the hypothetical consummation of a sale at market value on the effective date of the appraisal. Exposure time is a retrospective opinion based on an analysis of past events assuming a competitive and open market".

This analysis considers the exposure time at a market related price such as the estimated market value herein. In estimating exposure time, sales are analyzed, real estate brokers and property owners are interviewed and statistics from published surveys are considered. The subject property is located in the northern portion of the Coral Gables Central Business District. Within and near the subject location it is very difficult to obtain larger parcels for development with most already purchased and planned for development. There has been a significant resurgence in demand of desirable sites and the subject area specifically has seen significant demand for all types of product with both new construction and redevelopment on-going at a rapid pace. The subject would therefore be very attractive to a developer. An exposure time for the subject is estimated at six to nine months. This estimate considers that the property would have been properly marketed and priced. If the property were not to have been priced correctly or marketed through proper channels, then it is not likely that neither the estimated market value nor the estimated exposure time would have been achieved.

Marketing Time

Marketing time is defined as "An opinion of the amount of time it might take to sell a real or personal property interest at the concluded market value level during the period immediately after the effective date of an appraisal. Marketing time differs from exposure time, which is always presumed to precede the effective date of an appraisal". The marketing time is estimated at six to nine months. This assumes that the property is properly marketed and priced correctly.

Typical Purchaser of the Subject

There is significant demand for new construction of all types in the subject area. Given the subject size and location the typical purchaser would be a developer with experience in mixed-use development on a large scale.

¹ The Dictionary of Real Estate Appraisal, 6th Edition, page 83

² The Dictionary of Real Estate Appraisal, 6th Edition, page 140

Highest and Best Use

The site is valued for its highest and best use, which may be defined as follows:

That reasonable and probable use that will support value as defined as of the effective date of the appraisal.

In analyzing the highest and best use, the following four questions are answered:

- 1. **Legally Permissible.** What uses are legally permitted on the subject site with respect to zoning ordinances and deed restrictions?
- 2. **Physically Possible.** What uses of those legally allowed are physically possible on the subject site?
- 3. **Financially Feasible.** Of those uses determined to be physically possible and legally permissible, which ones will produce a positive return?
- 4. **Maximally Productive.** Of those that are feasible, legally permissible, and physically possible, which will produce the highest rate of return or value?

As Vacant

The subject property is zoned C, Commercial District, assuming a "High-Rise Intensity" designation on the complete site based on a hypothetical condition. The estimated value herein is based on the subject property being zoned C, Commercial District by the city of Coral Gables, FL, which permits mixed-use projects. It is being valued based upon the hypothetical condition that it carries a "High-Rise Intensity" designation. The maximum building height is 150 feet, or 190.5 feet with "Mediterranean bonuses" (provided for designs that conform to the City's standards for Mediterranean Revival style architecture). The maximum FAR (Floor Area Ratio) is 3.0, or 3.5 with Mediterranean bonuses and up to 4.75 with TDR's in the CBD. These FAR limits do not include square footage allocated to parking structures. Parking requirements vary by uses based on the square footage for each use. Permitted uses include commercial uses, and mixed-use projects with a residential component. Residential uses are only allowed as part of mixed-use projects. Market analysis shows that with demand growing steadily for office and retail uses, a robust lodging market and a very strong residential market, and with recent supply growth being relatively constrained (with the possible exception of the residential market), a variety of uses are likely to be potentially feasible. More likely though is retail and street level office uses at the ground level compared to other uses, whereas other uses are more likely to be profitable on upper floors such as office and residential. This makes it likely that a mixed-use project would be the most profitable use.

As Improved

The subject property is being valued as vacant land and therefore an analysis of the highest and best use as improved is not applicable.

Appraisal Process

An analysis of three separate approaches to value; sales comparison approach, cost approach, and income capitalization approach, will be considered to estimate the value of the subject property. Although these three approaches to value are considered within every appraisal report, they may not be applicable to each and every property being appraised.

The cost approach is based on the principle of substitution which states that an informed purchaser would not pay more for a property than the cost of reproducing a property with the same utility. The cost approach can often yield reliable estimates of value for new construction. This approach entails estimating the cost of producing the improvements, deducting an estimate of depreciation, then adding the value of the site as if vacant. To this value an entrepreneurial incentive is added to arrive at the estimated value by the cost approach.

The income capitalization approach is based on the concept that value is created by the expectations of future benefits and higher earnings should result in higher values. Income producing real estate is purchased for the right to receive future income. The income capitalization approach consists of methods to analyze a property's capacity to generate income, and a reversion, and convert these monetary benefits into an estimate of value.

The sales comparison approach is based on the principle of substitution which suggests that, within competitive markets, similar products will realize similar prices. Inherent in this concept is the premise that a purchaser would not pay more for a property than the cost to acquire another property with the same amenities and utility.

The final steps in the appraisal process are review and reconciliation of the data and conclusions. In reaching a final conclusion of value, the entire process involving the approaches that were estimated must be reviewed for accuracy, completeness and consistency. After analysis, evaluation and reconciliation of the indications a value is estimated. The essence of this final reconciliation should be a defensible and rational conclusion of value.

The only approach used in this appraisal is the sales comparison approach. The income capitalization approach and the cost approach are not applicable to the valuation of the subject property.

Cost Approach

The basis of the cost approach is the principle of substitution. This principle suggests that a prudent buyer would not pay more for a property than the cost to acquire a similar site and construct comparable improvements.

Following are the procedures for preparing the cost approach.

- 1. Estimate the value of the land as though vacant and available to be developed to its highest and best use.
- 2. Determine which cost basis is most applicable to the assignment: reproduction cost or replacement cost.
- 3. Estimate the direct (hard) and indirect (soft) costs of the improvements as of the effective appraisal date.
- 4. Estimate an appropriate entrepreneurial profit or incentive from analysis of the market.
- 5. Add estimated direct costs, indirect costs, and the entrepreneurial profit or incentive to arrive at the total cost of the improvements.
- 6. Estimate the amount of depreciation in the structure and, if necessary, allocate it among the three major categories: physical deterioration, functional obsolescence, and external obsolescence.
- 7. Deduct the estimated depreciation from the total cost of the improvements to derive an estimate of their depreciated cost.
- 8. Estimate the contributory value of any site improvements that have not already been considered. (Site improvements are often appraised at their contributory value i.e., directly on a depreciated-cost basis but may be included in the overall cost calculated in Step 3 and depreciated, if necessary).
- 9. Add land value to the total depreciated cost of all the improvements to develop the market value of the property.
- 10. Adjust for personal property (e.g., furniture, fixtures, and equipment) or intangible assets that are included in the appraisal.
- 11. Adjust the value conclusion, which reflects the value of the fee simple estate, for the property interest being appraised to arrive at the indicated value of the specified interest in the property. ¹

As the subject property is unimproved vacant land, the cost approach is not applicable.

¹ The Appraisal of Real Estate, 14th Edition, 2013, Pages 568 and 569

Income Capitalization Approach

Income producing real estate is typically purchased as an investment, and from an investor's point of view earning power is the critical element affecting property value. One basic investment premise holds that the higher the earnings, the higher value, provided the amount of the risk remains constant. An investor who purchases income-producing real estate is essentially trading present dollars for the expectation of receiving future dollars. The income capitalization approach to value consists of methods, techniques, and mathematical procedures that an appraiser uses to analyze a property's capacity to generate benefits (i.e., usually the monetary benefits of income and reversion) and convert these benefits into an indication of present value.¹

In the income capitalization approach, an appraiser analyzes a property's capacity to generate future benefits and capitalizes the income into an indication of present value. The principle of anticipation is fundamental to the approach.²

An income capitalization approach was not applied as it was not within the scope of this appraisal. Since this approach is typically not considered by purchasers of this property type, not using it does not limit the reliability of the value estimated herein.

Appraisal of Real Estate, 14th Edition, 2013, Page 439

² Ibid., 439

Sales Comparison Approach

The sales comparison approach is based on the principle of substitution. The principle of substitution holds that the value of property tends to be set by the cost of acquiring a substitute or alternative property of similar utility and desirability within a reasonable amount of time.¹

In the Sales Comparison Approach, an opinion of market value is developed by comparing properties similar to the subject property that have recently sold, are listed for sale, or are under contract (i.e., for which purchase offers and a deposit have been recently submitted). A major premise of the sales comparison approach is that an opinion of the market value of a property can be supported by studying the market's reaction to comparable and competitive properties.

Qualitative analysis is a relative comparison process without mathematics. Sales are ranked based upon their desirability as compared to the subject. Comparisons can be expressed as plus or minus as opposed to dollar or percentage adjustments.

Quantitative analysis is the process of applying mathematical techniques. Sales are adjusted to the subject property on a dollar or a percentage basis. One method of supporting adjustments is through *paired data analysis*. This method analyzes two sales and attributes the difference in their sales prices to the characteristic which is different. This analysis requires an abundance of sales data which is frequently not available.

Qualitative analysis is used herein to estimate a value by the *sales comparison approach*. Characteristics of the sales considered superior to the subject are given a minus (-) adjustment. Those characteristics of the sales considered inferior to the subject are given a plus (+) adjustment. Each sale is given an overall adjustment indicating how it compares to the subject.

On the following page is a grid of the sales used for comparison to the subject property.

-

¹ The Appraisal of Real Estate 14th Edition, 2013, page 379

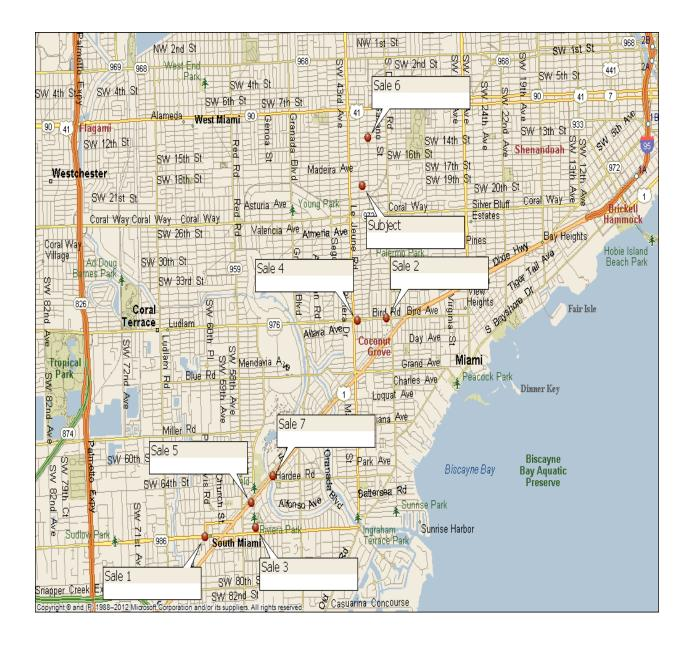
Vacant Land Sales Grid

Following is a grid of the comparable sale properties used for comparison to the subject property.

Sale	Sale Date	Location	Zoning	Sale Price	Sq. Ft. Size	Price/ Sq.Ft.
1	July 2015	6201 Sunset Drive South Miami	TODD- MU5	\$8,800,000	25,366	\$347
2	June 2015	3734 to 3750 Bird Road and 3090 SW 37 th Avenue Miami	T6-12-O	\$10,100,000	50,650	\$199
3	June 2015	1520 San Ignacio Avenue Coral Gables	С	\$3,800,000	15,364	\$247
4	April 2015	4015 – 4135 Laguna Street and 351 Altara Avenue Coral Gables		\$11,000,000	43,500	\$253
5	April 2015	1542 – 1564 South Dixie Highway Coral Gables	С	\$16,500,000	59,559	\$277
6	August 2014	1200 Ponce de Leon Boulevard Coral Gables	С	\$6,650,000	28,502	\$233
7	March 2016	1350 S. Dixie Highway Coral Gables	С	\$43,333,000	115,870	\$374
Subject		South side of Minorca Avenue, between Salzedo Street and Ponce de Leon Boulevard Coral gables	C		35,000	

Note: The subject property is zoned C, Commercial District by the city of Coral Gables, FL. This appraisal has a hypothetical condition that the west portion of the site (lots 5 to 11 consisting of 17,500 square feet) that has a land use of mid-rise development is being considered with a land use of hi-rise development, similar to the remainder of the site. This is at the client's request. Any change in this hypothetical condition would alter the opinions and/or conclusions of value, herein. The reader is strongly advised to be very familiar with this hypothetical condition and how it would affect value.

Vacant Land Sales Map



Property Location

6201 Sunset Drive South Miami, FL 33143 Miami-Dade County

Property Identification

Tax ID: 09-4025-000-0610

WRI No: 303900

Units of Comparison

Price/Sq.Ft.: \$346.92 Price/Acre: \$15,172,414



Property Description

Square Feet: 25,366
Acres: 0.58
Topography: Grade level
Shape: Square

Zoning: TODD (MU-5), Transit Oriented Development District (Mixed Use-5) by South

Miami, FL

Recording Information

Sale Price: \$8,800,000 Sale Date: July 2015 ORB/Page: 29717/4382

Grantor: Bindor Development, LLC Grantee: 6201 Sunset Medical Plaza, Ltd.

Financing: All cash to the seller

Prior Sale: None in the past five years

Comments

This site is on a major corner directly across the street from Baptist Health Systems South Miami Hospital complex and just to the south of Larkin Hospital. South Dixie Highway is to the east as is the South Miami Business District. It is also surrounded by parcels that are owned by the hospital. Proposed for the property is a five-story 62,000 square foot office building with garage parking. Delivery is expected to be in 2018.

Property Location

3734 to 3750 Bird Road and 3090 SW 37^{th} Avenue

Miami, FL

Miami-Dade County

Property Identification

Tax ID: 01-4120-070-0010

WRI No: 303901

Units of Comparison

Price/Sq.Ft.: \$198.18 Price/Acre: \$8,632,479



Property Description

 Square Feet:
 50,965

 Acres:
 1.17

Topography: Grade level Shape: L-Shape

Zoning: T6-12-O, Urban Core Transect District by the city of Miami, FL

Recording Information

Sale Price: \$10,100,000 Sale Date: June 2015 ORB/Page: 29667/4064

Grantor: Treo Douglas Station, LLC

Grantee: MCREF Bird Road Development Phase II, LLC

Financing: All cash to the seller

Prior Sale: \$5,700,000 in November 2013 as a distressed sale

Comments

This site is located in the very active Bird Road area just east of and south of the City of Coral Gables boundary. It is L-shaped having frontage on two major roadways and is just north of South Dixie Highway and a rapid transit Metrorail station. Mill Creek Residential, a very active apartment developer has purchased the site to seek approvals for a 181-unit development to complement their adjacent development of 262 units.

Property Location

1520 San Ignacio Avenue Coral Gables, FL 33146 Miami-Dade County

Property Identification

Tax ID: 03-4130-009-1520

WRI No: 303902

Units of Comparison

Price/Sq.Ft.: \$247.33 Price/Acre: \$10,857,143



Property Description

Square Feet: 15,364 Acres: 0.35

Topography: Grade level Shape: Rectangular

Zoning: C, Commercial District by the City of Coral Gables

Recording Information

Sale Price: \$3,800,000 Sale Date: June 2015

ORB/Page: 29664/4205-4206

Grantor: Holston Apartments,Inc.
Grantee: 1515 Sunset, LLC
Financing: All cash to the seller
Prior Sale: None in the past five years

Comments

This was the purchase of a property in the southern portion of Coral Gables commercial properties and just outside of the City of South Miami and essentially within the Business District. It contains a 7,250 square foot two story office building which will be demolished to make way for new development. The buyer is developing an office/retail building surrounding it on the east and south sides. Although this is an adjoining owner, no premium was paid for the purchase.

Property Location

4015 to 4135 Laguna Street and 351 Altara Avenue Coral Gables, FL 33146 Miami-Dade County

Property Identification

Tax ID: 03-4120-017-0450 and

03-4120-017-0480

WRI No: 301781

Units of Comparison

Price/Sq.Ft.: \$252.87 Price/Acre: \$11,000,000



Property Description

Square Feet: 43,500 Acres: 1

Topography: Grade level Shape: Rectangular

Zoning: MXD3, Mixed Use Overlay District Number 3 by the city of Coral Gables, FL

Recording Information

Sale Price: \$11,000,000 Sale Date: April 2015 ORB/Page: 29591/3292

Grantor: Merrick Partners, LLC

Grantee: Terrace Mountain Investors IV, LLC

Financing: All cash to the seller
Prior Sale: None in the past five years

Comments

This is a rectangular site located in the Merrick Park area of the City of Coral Gables. It is just south of Brid Road and just east of Le Jeune Road. It has frontage of 435 feet and a depth of 100 feet allowing mixed use development. This area is very active with similar development. It was marketed at \$12 million for several years with the owner being firm in what would be acceptable. The site contains numerous one and two story office/showroom buildings with month-to-month tenants. A Texas developer purchased the site for mixed-use development.

Property Location

1542 - 1564 South Dixie Highway Coral Gables, FL 33146 Miami-Dade County

Property Identification

Tax ID: 03-4130-010-0010 and 03-

4130-010-0011

WRI No: 303904

Units of Comparison

Price/Sq.Ft.: \$277.04 Price/Acre: \$12,043,796



Property Description

Square Feet: 59,559 Acres: 1.37

Topography: Grade level Shape: Rectangular

Zoning: C, Commercial District by the city of Coral Gables, FL

Recording Information

Sale Price: \$16,500,000
Sale Date: April 2015
ORB/Page: 29578/0168
Grantor: Riviera Plaza LLC
Grantee: Riviera Plaza Holding, LP
Financing: All cash to the seller
Prior Sale: None in the past five years

Comments

This is a rectangular site with three street frontages. There is a large parcel and a very small elongated parcel (5,399 square feet) for parking along the Madruga Street side separated by an alley. The property contains several adjoining retail and office buildings of one and two stories. The buildings contain approximately 44,000 square feet and are in fair to good condition. Most of the property is either leased month-to-month or on short term leases. One tenant has a lease until 20-19 and would have to be bought out to vacate which would allow for large scale new development. The building improvements contribute possibly \$2 million based on the income leaving \$250 per square for land value.

Property Location

1200 Ponce de Leon Boulevard Coral Gables, FL 33134 Miami-Dade County

Property Identification

Tax ID: 03-4108-009-2390

WRI No: 303718

Units of Comparison

Price/Sq.Ft.: \$233.32 Price/Acre: \$10,230,769

Price/Unit:

Property Description

Square Feet: 28,502 Acres: 0.65

Topography: Grade level Shape: L Shape

Zoning: C, Commercial District by the city of Coral Gables, FL

Recording Information

Sale Price: \$6,650,000
Sale Date: August 2014
ORB/Page: 29275/3288
Grantor: 1200 Ponce, LLC
Grantee: Ofizzina 1200, LLC
Financing: All cash to the seller
Prior Sale: None in the past five years

Comments

This is the sale of a parcel located at the southwest corner of Antilla Avenue and Ponce de Leon Boulevard in the city of Coral Gables. At the time of the purchase, it contained a two-story 12,876 square foot building. The buyer intends to build a 16 story office building containing 96,427 square feet, 47 units and 322 parking spaces.



Property Location

1350 South Dixie Highway Coral Gables, FL 33146 Miami-Dade County

Property Identification

Tax ID: 03-4130-004-0021

WRI No: 303913

Units of Comparison

Price/Sq.Ft.: \$373.98 Price/Acre: \$16,290,671

Property Description

Square Feet: 115,870
Acres: 2.66
Topography: Grade level
Shape: Square

Zoning: C, Commercial District by the city of Coral Gables, FL

Recording Information

Sale Price: \$43,333,000 Sale Date: March 2016 ORB/Page: 30021/3287

Grantor: Coral Park Inn, LLC
Grantee: 1350 S Dixie, LLC
Financing: All cash to the seller
Prior Sale: None in the past five years

Comments

This property is located on South Dixie highway in the southern portion of the Coral Gables commercial area very close to the South Miami Business District. It is northeast of the South Dixie Highway intersection with Red Road. Currently on the site is Holiday Inn which will be demolished to make way for a recently approved mixed-use development to be known as Paseo de la Riviera. This will consist of 236 multi-family residential units, a 252-unit hotel and 18,400 square feet of commercial space. The property was placed under contract in the beginning of the last quarter of 2015, subject to obtaining approvals for certain densities.



Adjustment Grid

Below is a grid which illustrates qualitative adjustments used to compare the comparable sales to the subject property. Percentage adjustments were not utilized. In order to utilize percentage adjustments, it would be necessary to pair (compare) sales to extract value differences. This is difficult as there is normally insufficient data to provide pairings for all value differences. Below is a grid which illustrates the adjustments made. A plus (+) sign indicates the unit of comparison of the sale must be adjusted upward as that characteristic is inferior to the subject. A minus (–) sign indicates the unit of comparison of the sale must be adjusted downward since the characteristic is superior to the subject. An equal (=) sign indicates the comparable sale characteristic is similar to the subject.

Sale	1	2	3	4	5	6	7
Price Per Square Foot	\$347	\$199	\$247	\$253	\$277	\$233	\$374
Property Rights Conveyed	=	=	=	=	=	=	=
Financing	=	=	=	=	=	=	=
Conditions of Sale	=	=	=	=	=	=	=
Market Conditions (Time)	+	+	+	+	+	++	II
Location		+	=	=	-	=	-
Zoning	=	=	=	=	=	=	-
Size	=	=	+	=	=	=	=
Shape	-	=	=	=	-	=	-
Other	=	=	=	=	-	=	=
Overall Adjustment	-	+	+	+	-	+	-

After considering the individual differences, either a plus (+), minus (-) or equal (=) sign has been placed in the "Overall" column. This indicates the overall adjustment that the sale would require as compared to the subject property.

Analysis of Sales

Following is the discussion and comparison of various characteristics of the sales as compared to the subject property.

Financing:

The financing of the sales did not indicate any adjustments of their sale prices are warranted for favorable financing. The sales were all financed with loans at or near market rates, or purchased for all cash.

Conditions of Sale:

This category considers if the comparable sales were arm's length. An arm's length sale means the buyer and seller each acted prudently, knowledgeably, and were under no necessity to buy or sell, i.e., a sale that is other than a forced or liquidation sale. Also considered are if any of the sales were purchased by an adjoining owner, whereby a premium was paid. None of the sales required adjustment for this category.

Market Conditions (Time):

This adjustment considers current market conditions as compared to market conditions in place at the time of the respective sale. Sales selling when market conditions were inferior were adjusted upward. Sales selling when market conditions were similar did not require adjustment. All sales sold in mid-2015 to late 2015 with Sale 7 closing in early-2016 but being placed under contract in late 2015. Sales 1 to 6 occurring in mid-2015 and earlier required upward adjustments to reflect trends in value. Sale 7 closing in early 20156 but occurring in late-2015 was not adjusted.

Location:

Sales considered superior to the subject were adjusted downward. Sales considered inferior to the subject were adjusted upward. Those sales considered similar did not require an adjustment. Sale 2 is considered inferior based on its general location and/or frontage. This sale required a positive adjustment. Sales 1, 5 and 7 are considered superior based on their general location and/or frontage. These sales required a negative adjustment. Sales 3, 4 and 6 were overall considered to be equivalent and required no adjustment.

Zoning:

The subject property is being appraised based upon the hypothetical condition that the zoning is "Commercial, High-Rise Intensity". Sales 3, 5, 6 and 7 have C, Commercial District zoning, with Sale 4 having I, Industrial and MXD, Mixed Use Zoning, Sale 1 having TODD (MU-5), Transit Oriented Development and Sale 2 having T6-12-O, Urban Core Transect District. None of the sales were considered to require an adjustment for zoning. However, Sale 7 allows a much higher density versus the other sales based on the approvals before closing with the purchase price being modified over time to account for the allowable density. This sale required a negative adjustment.

Size and Shape:

The size adjustment is based on the principle of economies of scale whereby larger sites tend to sell for less per square foot. Smaller sites were considered superior and adjusted downward, larger sales were considered inferior and adjusted upward and those sales similar in size were not adjusted. All sales except for Sale 3 were considered to be comparable to the subject and were of a size range where no adjustment could be supported. Sale 3 in Coral Gables, was below the 20,000 square foot threshold of higher density development. The opposite of economies of scale is true in this instance with a positive adjustment necessary.

The subject site is rectangular and 100 feet wide with 350 feet of frontage. The frontage is extensive and desirable, but the depth is limited. Sales 1, 5 and 7 were considered superior in shape as compared to the subject requiring negative adjustments. Sales 2, 3, 4 and 6 were elongated like the subject, irregular shaped or in two sections. These sales required no adjustment.

Other:

This considers building improvements which contribute value at time of sale. Sales 5 and 7 had improvements that contribute value above that of demolition costs. These sales required negative adjustments. The remaining sales did not have improvements whereby their contribution would be in excess of demolition costs.

Conclusion of Land Value by the Sales Comparison Approach

The sales comparison approach compared similar properties to the subject property and adjustments were made for the pertinent characteristics. Based on these comparisons a value was estimated for the subject property. Sale prices per square foot range from \$199 to \$374 with a mean of \$276 per square foot and a median of \$253 per square foot.

After adjustments on a cumulative basis, Sales 2, 3, 4 and 6 (\$199 to \$247 per square foot) are inferior and required positive adjustments while Sales 1, 5 and 7 (\$277 to \$374 per square foot) are superior and required negative adjustments. Therefore, the subject value should be above \$247 per square foot and below \$277 per square foot.

Also considered is a contract in the southeastern portion of the Merrick Park area for a 21,000 square foot site. This confidential contract is on a main road (Ponce de Leon Boulevard or LeJeune Road) north of South Dixie highway. It is a corner location ad given that it is over 20,000 square feet it allows higher density than parcels less than 20,000 square feet. The site is zoned C, Commercial District with a Mid-Rise designation and having a mixed use overlay. The buyer is to occupy a portion of the building as a retailer. The contract price is \$6,500,000 or \$310 per square foot. Of note is that there is an assignment in place that likely won't close for a total price of \$380 per square foot with the assignor to leaseback a portion of the proposed project.

After considering the sales data available and the factors influencing value described, it is concluded that the subject land has a value, as if vacant, of \$265 per square foot. The estimated land value equals 35,000 square feet times \$265 per square foot, equal to \$9,300,000 (rounded).

Reconciliation of Value

The reconciliation process considers the approaches which were utilized in this report. Each approach to value is analyzed as to its reliability and applicability. These approaches indicated the following values:

Cost Approach Not applicable

Income Capitalization Approach Not applicable

Sales Comparison Approach \$9,300,000

The cost approach estimates the land value and adds the depreciated value of the improvements. As the land being appraised is vacant, this approach is not applicable and was not applied herein.

The income capitalization approach analyzes the projected income and expenses of a property and capitalizes the net income into a value estimate. Typically, vacant land is not purchased based on its ability to generate income. This approach is not applicable and was not applied herein.

The sales comparison approach compares sales of similar properties to the subject property and is the only applicable approach to value. These sales were analyzed for differences such as conditions of sale, financing, market conditions, location, zoning, shape/size, and other characteristics. The strength of this approach relies on the quality of the comparable sales. Sales which closely resemble and can be compared easily with the subject are most desirable. The sales utilized were considered comparable and make the sales comparison approach the only reliable indication of value.

As the subject property is vacant land total reliance was placed on the sales comparison approach. The subject property has an indicated market value of the fee simple interest *subject to a hypothetical condition* as of May 7, 2016 in the amount of \$9,300,000

This appraisal report contains a hypothetical condition. The reader is strongly advised to be familiar with the definition of a hypothetical condition because it is significant in understanding the premise of this appraisal. The definition is detailed on page 2 in the letter of transmittal. It is applicable to this appraisal because a change in the hypothetical condition would cause a change in the opinions and conclusions herein.

Addenda



County Area Description

Miami-Dade County and Area Description

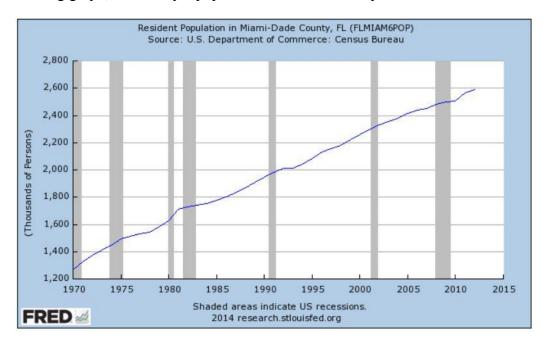
General Overview

Miami-Dade County, often referred to as "Miami" is known internationally for its weather, beaches, banking, fine art, shopping, and Latin culture. While many pass through the Cruise Capital of the World, 2.5 million people call it home.

Miami-Dade County is at the southeastern tip of Florida and is the south-easternmost state in the continental United States. Its land area is approximately 1,946 square miles and is bordered by Broward, Collier, and Monroe Counties to the north, southwest, and south, respectively. The county is bordered by the Atlantic Ocean to the East and Everglades National Park to the West.

Demographics

As of the 2013 Census report, Miami-Dade County has 2,496,435 residents. Over half of those were born outside the United States; 70 percent fall between the ages of 25 and 55. As depicted in the following graph, the county's population has risen steadily since 1970.



Miami-Dade County Population Projections						
2015 Projection based on 2011 Estimate	Percentage change 2011 to 2015	2020 Projection based on 2011 Estimate	Percentage change 2011 to 2020			
2,591,790	3.8%	2,717,631	4.9%			

Miami has a positive reputation for international business, and developers are marketing their new projects to those individuals. Therefore, the county's population is expected to increase at an even greater rate approaching the year 2020.

Miami is the largest city in the County. Other populous municipalities include Hialeah, Miami Gardens, Miami Beach, and unincorporated land. Actively growing are some new cities since 2000 such as Cutler Bay and Doral.

Brief History

Miami was founded in 1866 after the end of Spanish rule in Florida. Before the turn of the century, prominent figures such as William and Mary Brickell and Henry Flagler established a community and connected the young city to the rest of the United States. Island people moved here for work.

In 1910, John Collins discovered fresh water on Miami Beach, and within a decade, the population soared, and businessmen bought up the land. The city quickly became a popular spot for tourists, but it crumbled under the hurricane of 1926. During the decades of war, parts of Miami-Dade County became training grounds for military. Residents then slowly built back up the tourism industry.

The early 1960's marked the beginning of the arrival of large numbers of Cuban Refugees into Miami-Dade County and South Florida. In the years following, significant numbers of immigrants have come from Haiti, Cuba and other Latin American countries.

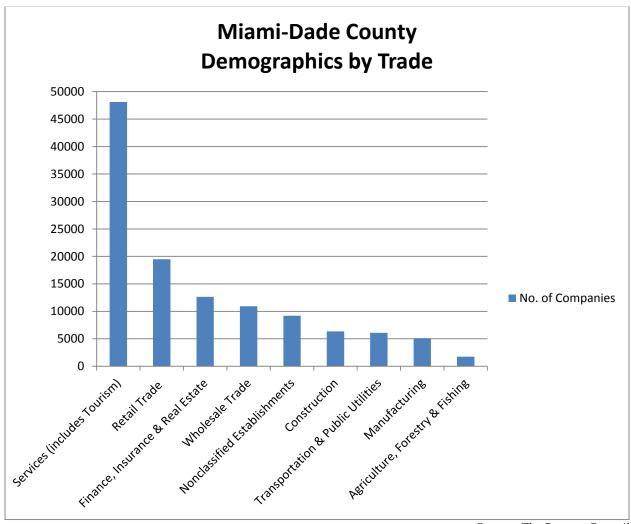
Government

Miami-Dade County has a strong mayor form of government, with nine elected individuals (one mayor and eight commissioners) making up the Miami-Dade County Board of Commissioners. The mayor appoints a professional administrator to manage the daily activities of the county government and a county attorney to handle its legal matters.

Some governmental activities, services and functions previously handled by individual municipalities are now handled by the county. Among these are real property assessment and valuation, health and welfare, most water and sewers, traffic engineering, public libraries, public transportation, public housing, urban renewal, seaport, airport, regional parks and air and water pollution control. In addition to these, Miami-Dade County provides services to the unincorporated areas of the county such as: police and fire protection, building and zoning regulation, trash and garbage collection and disposal, parks and recreation, consumer protection and corrections and rehabilitation of adults and youth offenders.

Economic Base

The primary industries that support Miami-Dade County's economy through employment are trade, transportation and utilities, followed by education/health services and government. The most known is tourism, a major industry for Miami-Dade County. The following chart reflects the county's demographics by trade, with tourism ranking the highest number of companies, followed by retail and finance, insurance and real estate.



Source: The Beacon Council

A year-round growing season allows the agricultural industry to be the top vegetable supplier and producer in the country. The industry employs more than 20,000 people and produces more than \$2.7 billion in economic benefits each year. As a result, agritourism has sprouted an industry throughout the agricultural area where visitors can sample and purchase locally grown products.

Transportation

Miami International Airport (MIA) and its linkages are considered to be the driving force for growth behind its surrounding area. Airport traffic in 2013 included over 40 million passengers, 2 million tons of freight, and 2 million tons of cargo. Other airports within the county include Kendall-Tamiami Airport and Opa-locka Executive Airport. The aviation industry directly and indirectly contributes \$26.7 billion and 282,043 jobs to the local economy.

PortMiami annual activity includes 4.3 million cruise passengers and 7.4 millions of tons of cargo. The port contributes more than \$27 billion annually to the South Florida economy and helps provide direct and indirect employment for more than 207,000 individuals. It had been undergoing construction for a two-way underwater tunnel between the port and downtown Miami. The Deep Dredge Project, set to deepen the channel from its current 42-foot depth to minus 50 feet in order to accommodate super cargo ships has been completed in 2015.

Within Miami-Dade County, major roads include the *Palmetto Expressway* (State Road No. 826), a major north/south expressway; the *Dolphin Expressway* (State Road No. 836), a major east/west expressway; *Interstate 95* and the *Florida Turnpike*. All of these represent Miami's expressway network and make almost any destination in Miami-Dade County within 30 to 45 minutes driving time.

Transportation systems include a Busway in south Miami-Dade County linking to Metrorail, an elevated rail rapid transit system connecting portions of Miami-Dade County. In July 2012, a new Metrorail station in MIA links south Miami-Dade County, downtown Miami and the entire elevated rail line. The enables seamless connections to the Metromover systems and to a web of transportation arteries in neighboring counties leading to the rest of Florida.

The Miami Intermodal Center (MIC) links the airport, East/West Rail, Amtrak, Tri-Rail, Airport/Seaport Connector and Metrorail mainline rail. Located near the State Road No. 836/State Road 112 Connector, it presently contains the bulk of the rental car agencies. East of the airport in the future it will contain retail, commercial, residential and tourist-designed development.

The Metromover automated people mover system is located in downtown Miami and is an off-shoot of the Metrorail system. There are also Metrobus buses, most of which are in service daily throughout the county. The Metromover system includes the Brickell Avenue financial district and also runs north to the Omni area. Other transportation services in Miami-Dade County include Tri-Rail, railroads and taxicabs. Railroad service by Amtrak is accessible in northwest Miami-Dade. Tri-Rail is South Florida's commuter train system which services Miami-Dade, Broward and Palm Beach Counties.

Education

Based upon student population, the Miami-Dade County School system is the fourth largest public school system in the nation with 415 institutions including elementary, middle, high, K-8, charter, alternative and magnet schools. Many private institutions exist as well.

Several colleges and universities located in the county are University of Miami, Barry University, Florida International University, Miami-Dade Community College, St. Thomas University, Florida Memorial College and Johnson & Wales University.

Medical

Miami-Dade County has the largest concentration of medical facilities in Florida. The largest institution is Jackson Memorial Medical Center, the second largest public hospital in the nation which shares many teaching, treatment and research capacities with the University of Miami. Private hospitals include Baptist Health System, Mercy, Miami Children's, and Mount Sinai.

Sports

Professional, college and even local neighborhood sports draw spectators, participants and investors to a high degree and create a positive atmosphere. Professional football (Miami Dolphins), basketball (Miami Heat), baseball (Miami Marlins) and ice hockey (Florida Panthers) are continual draws. As of January 2014, business negotiations are currently underway to bring Major League Soccer to Miami. There are two horse tracks and a dog track. Several of these tracks have been approved for slot gambling or table gambling, depending upon location in a municipality or Indian reservation. Also offered are golf, tennis, as well as the numerous water sports, given the significant bodies of water.

Arts and Culture

Known for the wealth of ethnic diversity and heritage, Miami-Dade County has a cultural mix of festivals, concerts, theater, and dance performances. Adrienne Arsht for the Performing Arts of Miami-Dade County opened in 2006 and is home to the Concert Association of Florida, Florida Grand Opera, Miami City Ballet, and the New World Symphony. The county is also home to several museums and wildlife attractions.

Summary

During its history, Miami-Dade County and the Greater Miami area have experienced significant changes and growth. Trends indicate that the growth will continue with Miami-Dade County rapidly becoming an international city with a diverse culture. The economic base and the bilingual population should continue to attract new residents and businesses into Greater Miami.

Sources including, but not limited to:

United States Census Bureau http://quickfacts.census.gov/qfd/states/12/12086.html

Miami-Dade County Portal www.miamidade.gov

The Beacon Council www.beaconcouncil.com

Federal Reserve Economic Data http://research.stlouisfed.org/fred2/

Miami Herald (various articles). http://www.miamiherald.com/