





COMMISSION 1ST READING REQUESTS:

- 1. Reduce building height while maintaining the same percentage of open space.
- 2. Show FPL powerline locations in drawings of the Underline.
- 3. Finalize the trolley contribution proposal.
- 4. Confirm the timing of the Underline improvements.
- 5. Update the Traffic Impact Study.
- **6.** Provide the Art in Public Places concept.
- 7. Update site plan to include more landscaping at the ground level.

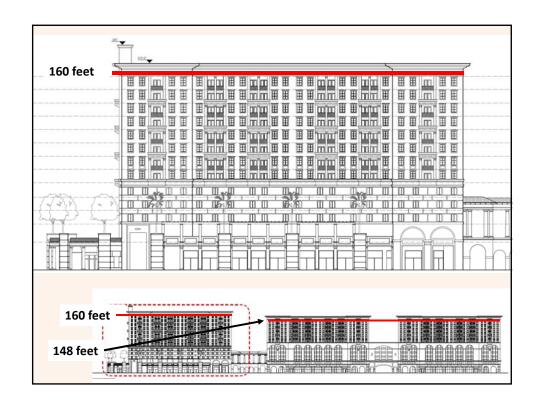
#1: BUILDING HEIGHT

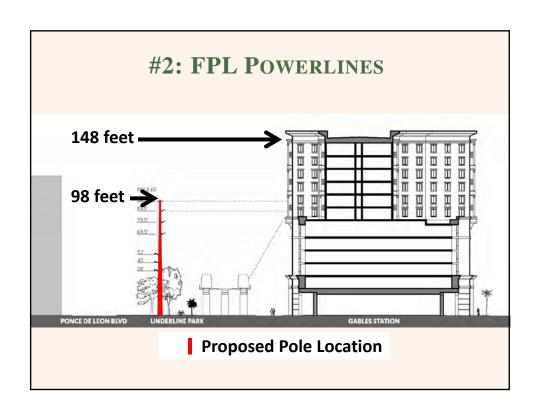
The request is justified because the Gables Station project is located on the only site in Coral Gables that:

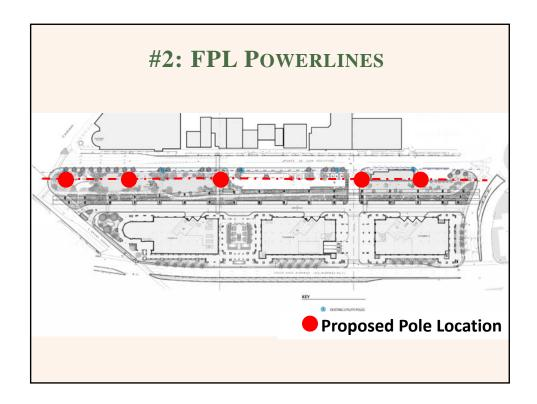
- 1. Directly abuts the Metrorail right-of-way, and
- 2. Is targeted for Mixed-Use redevelopment, and
- 3. Is of a sufficient size to accommodate a Mixed-Use project.

Therefore, approval of additional height at this site does not create a precedent for other sites along US1.

Due to the specific site characteristics of this Mixed-Use redevelopment site adjacent to Metrorail and its associated noise and visual impacts, <u>Staff recommends approval of the project at the height proposed by the Applicant: 160 feet for Building A and 148 feet for Buildings B and C.</u> The proposed height is less than the maximum height allowed in the City (190'6".)



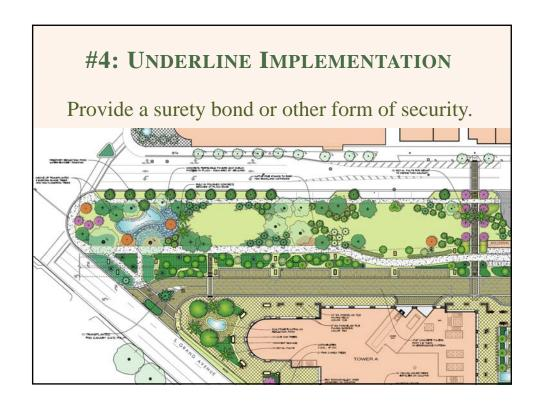




#3: MOBILITY CONTRIBUTION

<u>Coral Gables Trolley</u>: Fund the purchase of one trolley and two years of operating costs of an extension or enhancement of the Coral Gables trolley.

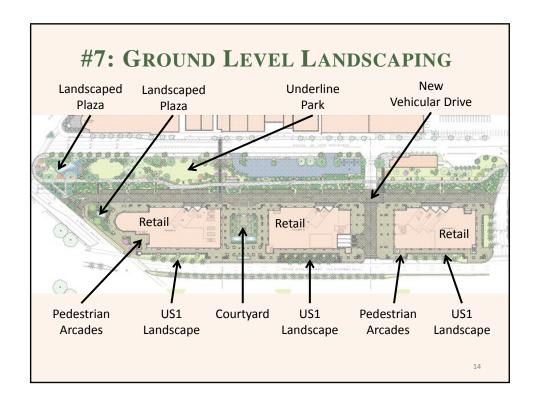
(<u>UM Shuttle</u>: If the Applicant contributes towards the extension of the University of Miami shuttle service, any contribution which has already been paid shall be refunded to the Applicant by the City.)

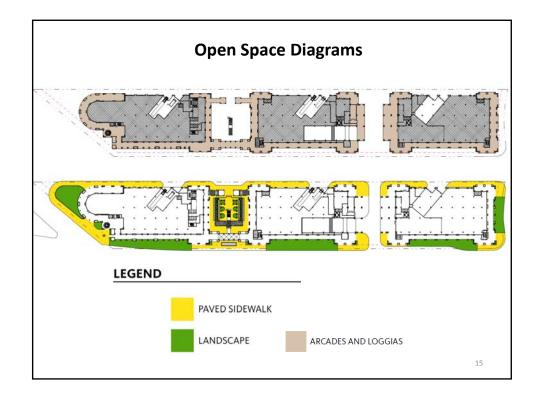




#6: ART IN PUBLIC PLACES

In connection with the City's Art in Public Places requirement, the Developer intends to incorporate publicly accessible works of art throughout the Project site and the Underline area, some of which will include works of art commemorating and acknowledging the Afro-Bahamian heritage of the McFarlane Homestead and Golden Gate neighborhoods. It is anticipated that these works of public art will be equivalent to the Project's total monetary obligation under the Art in Public Places Ordinance. Thank you for your attention to this matter.





RECOMMENDATION

Request #1: Comprehensive Plan Map Amendment $\underline{ \textbf{APPROVAL} }$

REQUEST #2: ZONING CODE MAP AMENDMENT

APPROVAL

REQUEST #4: PLANNED AREA DEVELOPMENT

APPROVAL WITH CONDITIONS

REQUEST #5: MIXED USE SITE PLAN

APPROVAL WITH CONDITIONS

.6



Gables Station

COMPREHENSIVE PLAN MAP AMENDMENT
ZONING MAP AMENDMENT
ZONING CODE TEXT AMENDMENT
PLANNED AREA DEVELOPMENT
MIXED USE SITE PLAN

215 and 251 S. Dixie Highway City Commission 2^{ND} Reading July 26, 2016

