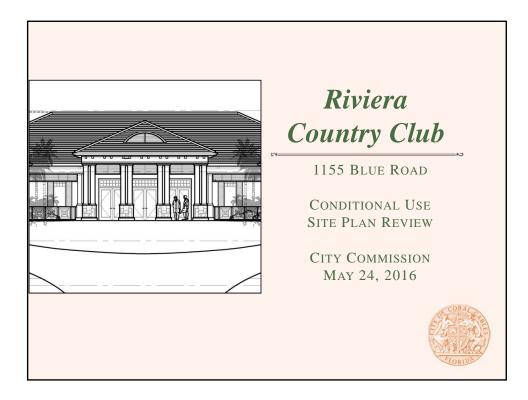
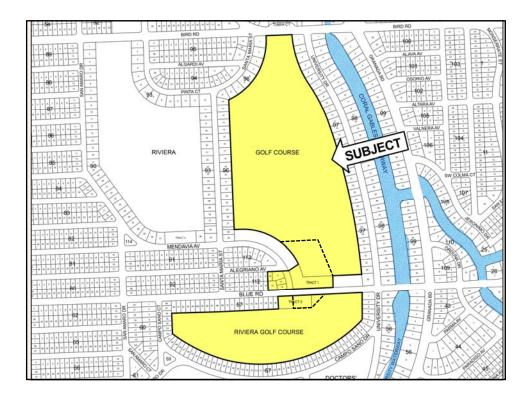
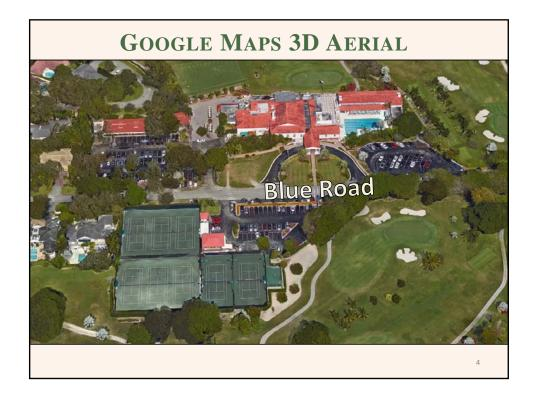
Exhibit D

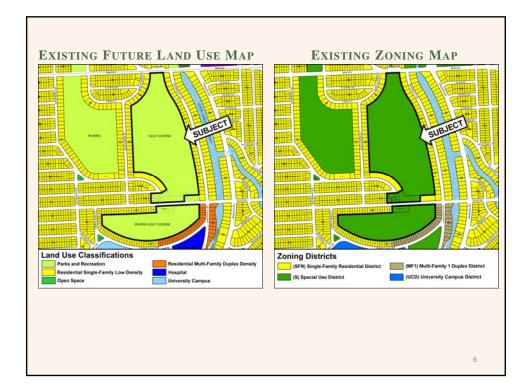




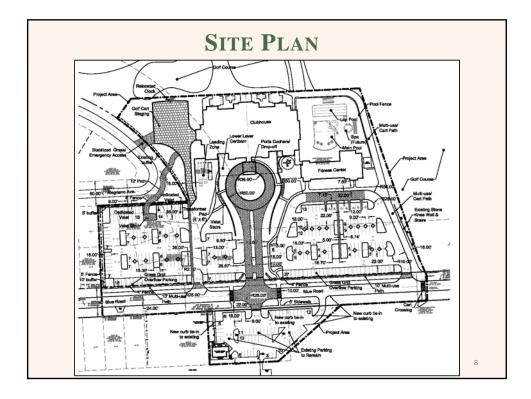


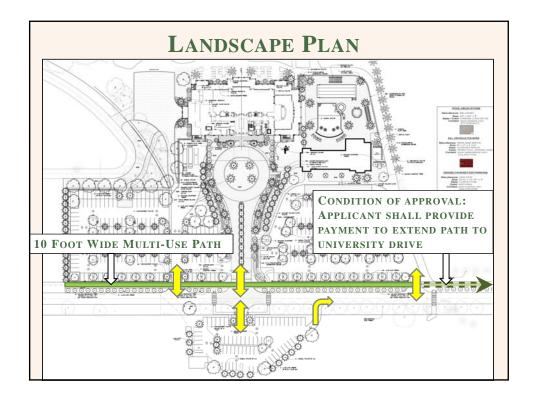











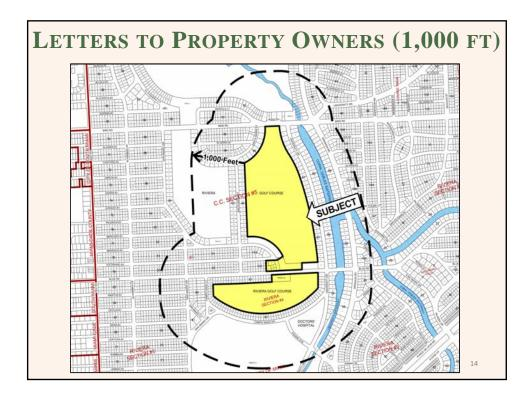






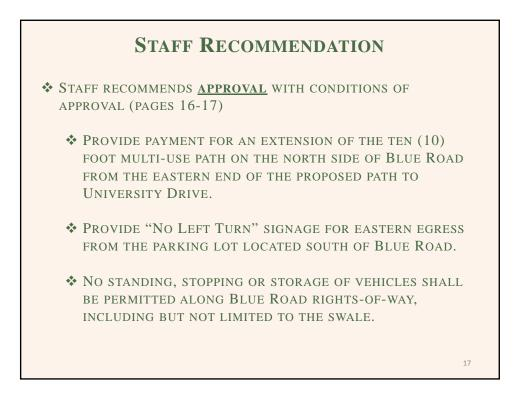
REVIEW TIMELINE		
1	DEVELOPMENT REVIEW COMMITTEE: 08.28.15	
2	NEIGHBORHOOD MEETING: 12.15.15	
3	BOARD OF ARCHITECTS: 02.11.16	
4	PLANNING AND ZONING BOARD: 04.13.16	
5	CITY COMMISSION 1 ST READING: 05.24.16	
6	CITY COMMISSION 2 ND READING: 06.14.16	

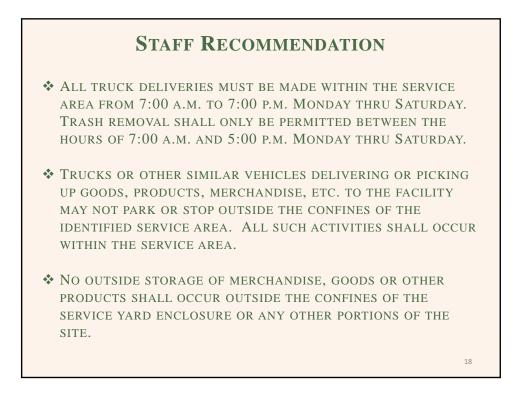
THE FOLLOWING HAS BEEN COMPLETED TO SOL	LICIT INPUT
AND PROVIDE NOTICE OF THE APPLICATION	
Түре	DATE
NEIGHBORHOOD MEETING	12.15.15
COURTESY NOTIFICATION – MAILED TO PROPERTY OWNERS WITHIN 1,000 FEET OF THE PROPERTY	04.01.16
POSTING OF PROPERTY	04.01.16
PZB LEGAL ADVERTISEMENT	04.01.16
POSTED PZB AGENDA ON CITY WEB PAGE/CITY HALL	04.01.16
POSTED PZB STAFF REPORT ON CITY WEB PAGE	04.08.16
CITY COMMISSION MEETING AGENDA POSTED ON CITY WEB PAGE	05.20.16

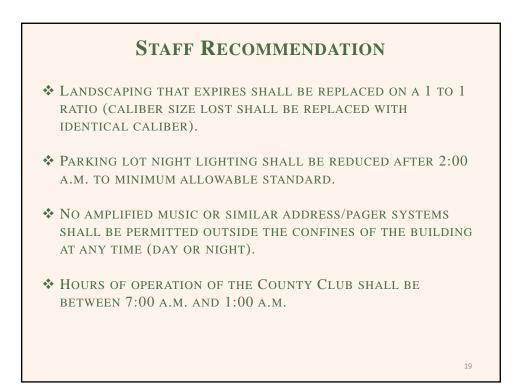


Туре	Permitted/ Required	PROPOSED
TOTAL SITE AREA	378,972 SQ. FT. (8.7 ACRES)	378,972 SQ. FT. (8.7 ACRES)
FLOOR AREA RATIO (FAR)	0.35 FAR	0.12 FAR
FAR X TOTAL SITE AREA	132,640 SQ. FT.	
TOTAL SQUARE FOOTAGE OF BUILDING		44,923 SQ. FT.
BUILDING HEIGHT	45'-0"	45'-0"
OPEN LANDSCAPING (35%)	132,640 SQ. FT.	145,926 SQ. FT.

<section-header><list-item><list-item><list-item><list-item><list-item>







PLANNING AND ZONING BOARD RECOMMENDATION

- At their meeting on April 13, 2016 the Planning and Zoning Board recommended approval (vote: 6–0) with staff's conditions, including three (3) additional conditions:
 - 1) TRAFFIC SAFETY DEVICES SHALL BE INSTALLED FOR THE PEDESTRIAN CROSSWALKS ON BLUE ROAD, SUBJECT TO APPROVAL BY THE DIRECTOR OF PUBLIC WORKS.
 - 2) EXTEND THE TEN (10) FOOT MULTI-USE PATH ON THE NORTH SIDE OF BLUE ROAD TO SANTA MARIA STREET.
 - 3) PROVIDE A TEN (10) FOOT LANDSCAPING BUFFER ALONG THE WESTERN EDGE OF THE PROPERTY BETWEEN THE PROPERTY LINE AND THE PROPOSED WALL, SUBJECT TO APPROVAL BY THE DIRECTOR OF PUBLIC SERVICE.

20

