CITY OF CORAL GABLES, FLORIDA

ORDINANCE NO	
--------------	--

AN ORDINANCE OF THE CITY COMMISSION OF CORAL GABLES, FLORIDA MAKING ZONING DISTRICT BOUNDARY CHANGES PURSUANT TO ZONING CODE ARTICLE 14. "PROCESS", SECTION 14-212, "ZONING CODE TEXT AND MAP AMENDMENTS", FOR CERTAIN PROPERTIES LOCATED AT LOTS 19A & 20 BLOCK 56 OF THE REVISED PLAT OF CORAL GABLES RIVIERA SECTION PART 4, CORAL GABLES FLORIDA FROM MULTI-FAMILY 1 DUPLEX (MF1) DISTRICT TO SPECIAL USE (S) DISTRICT; AND ASSIGNING A ZONING DESIGNATION OF SAME, SPECIAL USE (S) DISTRICT FOR THE ABUTTING PROPERTY LEGALLY DESCRIBED AS THAT PORTION OF THE UN-DUG UNIVERSITY WATERWAY IN BLOCK 56 OF THE REVISED PLAT OF CORAL GABLES RIVIERA SECTION PART 4, CORAL GABLES, FLORIDA; PROVIDING FOR A REPEALER PROVISION, SEVERABILITY CLAUSE, AND PROVIDING FOR AN EFFECTIVE DATE. (LEGAL DESCRIPTION ON FILE)

WHEREAS, the City of Coral Gables is requesting a change of zoning from "Multi-Family 1 Duplex (MF1)" to "Special Use (S)" for properties legally described as Lots 19A and 20, Block 56 of the revised plat of Coral Gables Riviera Section Part 4, Coral Gables, and assigning a Zoning designation of same, Special Use (S) District, for the abutting property legally described as that portion of the un-dug University Waterway in Block 56 of the revised plat of Coral Gables Riviera Section Part 4, Coral Gables, Florida;

WHEREAS, the proposed change of zoning is being submitted concurrently with a proposed Comprehensive Plan map amendment, Conditional Use Site Plan, and re-plat;

WHEREAS, Staff finds that the procedures for reviewing and recommending on a proposed change of zoning are provided in Zoning Code Article 14 "Process," Section 14-212 "Zoning Code Text and Map Amendments," and that the proposed zoning map amendment has met those criteria and standards:

WHEREAS, after notice of public hearing duly published and notifications of all property owners of record within one-thousand and five hundred (1,500) feet, a public hearing was held before the Planning and Zoning Board/Local Planning Agency of the City of Coral Gables on August 11, 2021, at which hearing all interested persons were afforded the opportunity to be heard;

WHEREAS, at the August 11, 2021, Planning and Zoning Board meeting, the Planning and Zoning Board/Local Planning Agency recommended approval regarding the proposed change of zoning (vote: 7-0);

WHEREAS, after notice of public hearing duly published and notifications

of all property owners of record within one-thousand and five hundred (1,500) feet, the City Commission held a public hearing on September 28, 2021 at which hearing all interested persons were afforded an opportunity to be heard; and,

WHEREAS, the City Commission held a public hearing on September 24, 2021 at which hearing all interested persons were afforded an opportunity to be heard and this application for change of zoning was approved on first reading;

WHEREAS, public hearings have been completed as indicated herein by the Coral Gables City Commission in consideration of a request to change the zoning pursuant to Florida Statutes, and including careful consideration of written and oral comments by members of the public.

NOW THEREFORE, BE IT ORDAINED BY THE COMMISSION OF THE CITY OF CORAL GABLES, FLORIDA:

SECTION 1. The foregoing 'WHEREAS" clauses are hereby ratified and confirmed as being true and correct and are hereby made a specific part of this Ordinance upon adoption hereof.

SECTION 2. The City of Coral Gables' request for a change of zoning from "Multi-Family 1 Duplex (MF1)" to "Special Use (S)" for properties legally described as Lots 19A and 20, Block 56 of the revised plat of Coral Gables Riviera Section Part 4, Coral Gables, and assigning a Zoning designation of same, Special Use (S) District, for the abutting property legally described as that portion of the un-dug University Waterway in Block 56 of the revised plat of Coral Gables Riviera Section Part 4, Coral Gables, Florida, is hereby approved.

SECTION 3. All ordinances or parts of ordinances that are inconsistent or in conflict with the provisions of this Ordinance are repealed.

SECTION 4. If any section, part of section, paragraph, clause, phrase or word of this Ordinance is declared invalid, the remaining provisions of this Ordinance shall not be affected.

SECTION 5. Pursuant to Section 163.3187(5)(c), Florida Statutes, the effective date of the small-scale comprehensive plan amendment approved by this ordinance shall be thirty-one (31) days after adoption by the Commission, if the amendment is not timely challenged.

DACCED AND ADOPTED THE	DAVOE	A D 2021
PASSED AND ADOPTED THIS	DAY OF	, A.D. 2021
TIBBLE THE TIEST TED TIME		, 11.D. 2021

APPROVED:

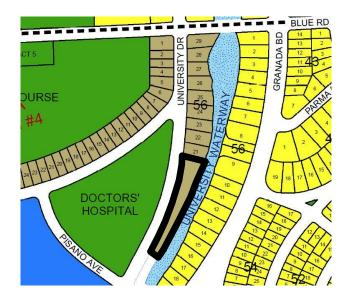
VINCE C. LAGO MAYOR ATTEST:

BILLY Y. URQUIA CITY CLERK

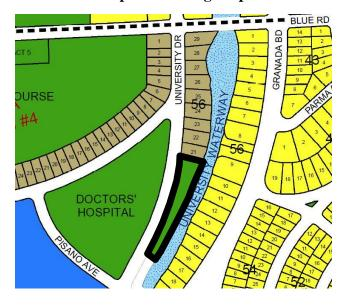
APPROVED AS TO FORM AND LEGAL SUFFICIENCY:

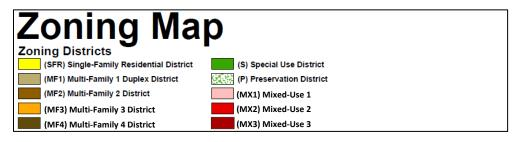
MIRIAM SOLER RAMOS CITY ATTORNEY

Existing Zoning Map:



Proposed Zoning Map:





Page 4 of 4 - Ordinance No.