
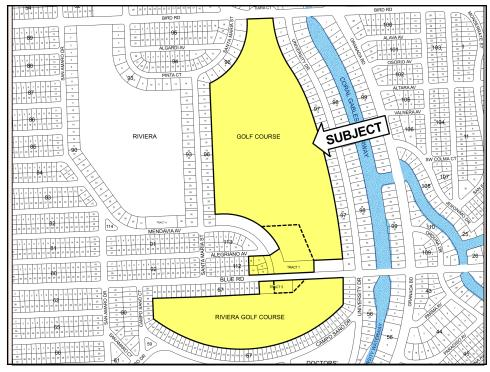
## Attachment D



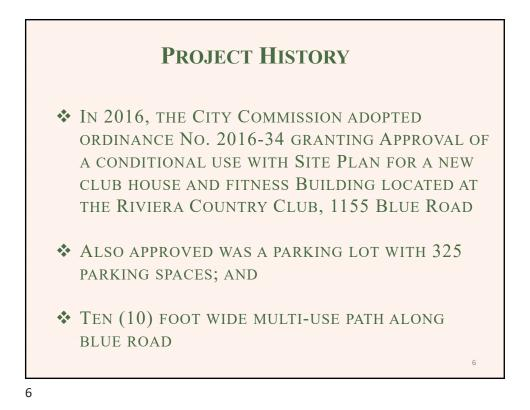


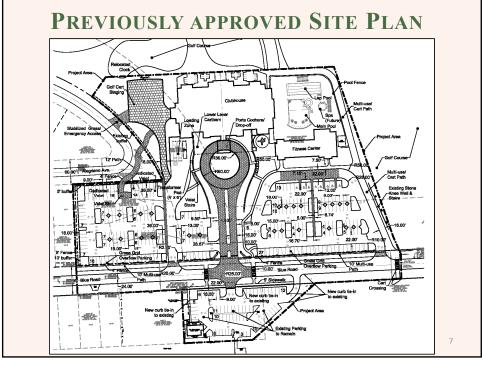


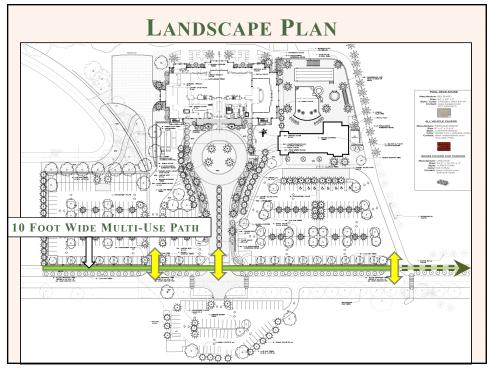






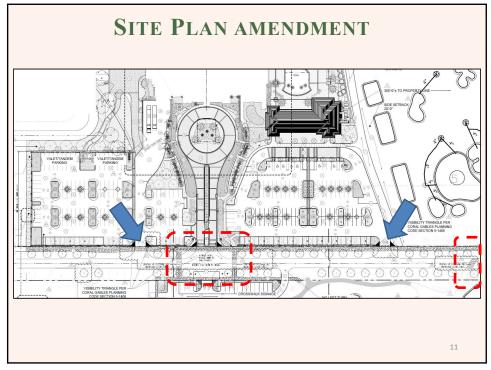






Түре	<b>Permitted</b> /	PREVIOUSLY
	REQUIRED	APPROVED
TOTAL SITE AREA	378,972 SQ. FT.	378,972 SQ. FT.
	(8.7 ACRES)	(8.7 ACRES)
FLOOR AREA RATIO (FAR)	0.35 FAR	0.12 FAR
FAR X TOTAL SITE AREA	132,640 SQ. FT.	44,923 SQ. FT.
BUILDING HEIGHT	45'-0"	45'-0"
OPEN LANDSCAPING (35%)	132,640 SQ. FT.	145,926 SQ. FT.







	<b>REVIEW TIMELINE</b>
1	NEIGHBORHOOD MEETING: 01.25.21
2	BOARD OF ARCHITECTS: 02.11.16
3	PLANNING AND ZONING BOARD: 02.10.21
4	CITY COMMISSION 1 <sup>ST</sup> READING: TBD
5	CITY COMMISSION 2 <sup>ND</sup> READING: TBD
-	

THE FOLLOWING HAS BEEN COMPLETED TO SOL	ICIT INPUT	
AND PROVIDE NOTICE OF THE APPLICATION		
Түре	DATE	
NEIGHBORHOOD MEETING	01.25.21	
COURTESY NOTIFICATION – MAILED TO PROPERTY OWNERS WITHIN 1,000 FEET OF THE PROPERTY	01.28.21	
POSTING OF PROPERTY	01.28.21	
PZB LEGAL ADVERTISEMENT	01.29.21	
POSTED PZB AGENDA ON CITY WEB PAGE/CITY HALL	02.05.21	
POSTED PZB STAFF REPORT ON CITY WEB PAGE	02.05.21	

