
Kenmare Street Vacation

DECEMBER 17, 2024





WHERE IS KENMARE STREET?

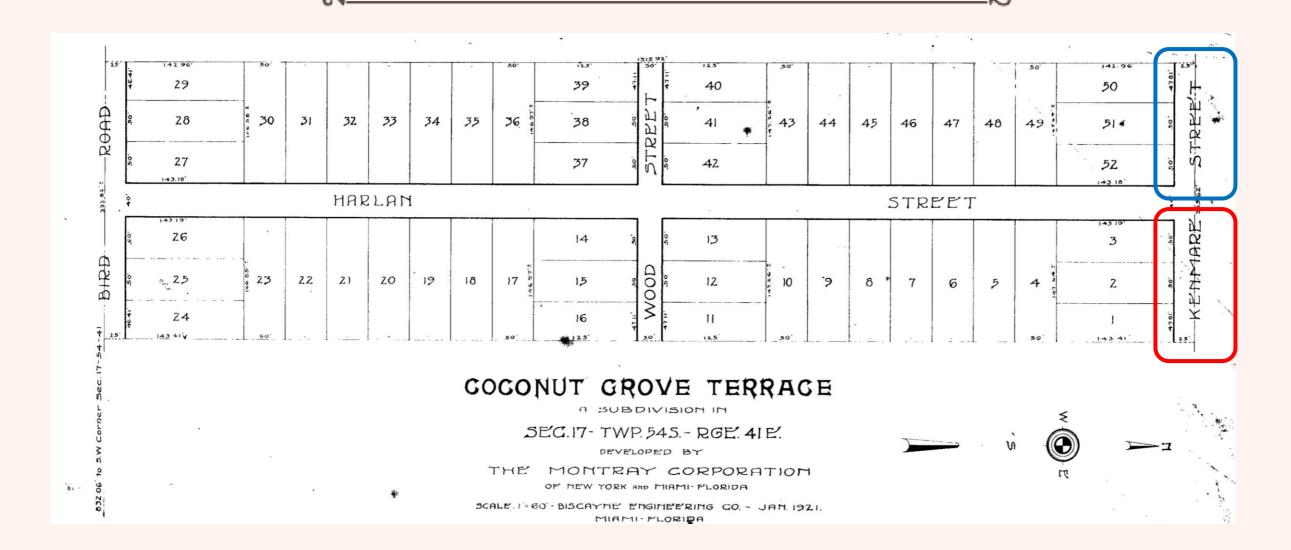




- ✓ Located east of Harlano Street, south of Cadima Avenue, and west of Rivera Drive.
- ✓ It lies between the properties of 510 Cadima Avenue, 3600 Riviera Drive, 3615 Harlano Street, and 3616 Riviera Drive.
- ✓ This section of Kenmare street no longer serves a public purpose and dead ends approximately 148-ft east of Harlano Street.
- ✓ It is not a part of the City's street network.
- ✓ Total area to be vacated is approximately 7,400 square feet.



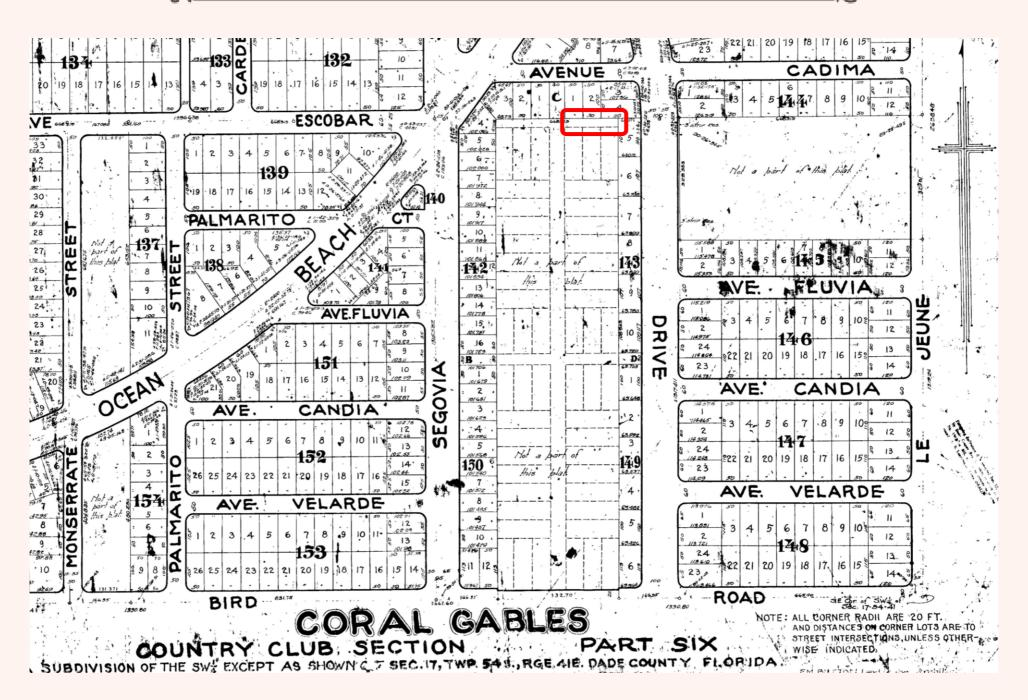
WHERE IS KENMARE STREET?



- ✓ Kemare Street is located within the Coconut Grove Terrace subdivision. It was plated in 1921 and recorded in Plat Book 6, Page 107 of the records of Miami-Dade County.
- ✓ The section of Kenmare Street located west of Harlano Street was vacated in 1958 by City Ordinance 1075.



WHERE IS KENMARE STREET?



✓ In 1925, the Coconut Grove Terrace subdivision became contained within the Coral Gables Country Club Part 6 subdivision, as recorded in Plat Book 20 page 1 of the records of Miami-Dade County, effectively condemning Kenmare Street to dead end roads.



